Screening for Appropriate Assessment

Draft Clare County Heritage Plan True to our Heritage 2024-2030

Planning Department

Clare County Council

November 2023



COMHAIRLE CLARE CONTAE AN CHLÁIR COUNTY COUNCIL

Table	of Contents	
1.0	Introduction	3
1.1	Background	3
1.2	Existing Situtation and Site Location	3
1.3	Legislative Context	12
2.0	Assessment Methodology	12
3.0	Assessment of Likely Effects	
4.0	Article 6(3) screening statement and conclusions	31
4.1	Concluding Statement	31

List of Figures

FIGURE 1	SACS WITHIN 15KM OF THE HERITAGE PLAN BOUNDARY.	9
FIGURE 2	SPAS WITHIN 15KM OF THE HERITAGE PLAN BOUNDARY	.10
FIGURE 3	NHAS AND PNHAS WITHIN 15KM OF THE HERITAGE PLAN BOUNDARY.	.11

List of Tables

TABLE 1	EUROPEAN SITES IN COUNTY CLARE AND WITHIN A 15KM OF THE COUNTY BOUNDARY	4
TABLE 2	NATURAL HERITAGE AREAS AND PROPOSED NATURAL HERITAGE AREAS IN COUNTY CLARE AND WITH	ΗN
	A 15KM BUFFER OF THE COUNTY BOUNDARY	6
TABLE 3	ASSESSMENT OF THE LIKELY SIGNIFICANT EFFECTS OF IMPLEMENTING THE DRAFT COUNTY CLARE	
	HERITAGE PLAN 2017-2023	.19

Appendix A Details of European Sites within County Clare

1.0 Introduction

1.1 Background

This report comprises information in support of Screening for Appropriate Assessment in line with the requirements of Article 6(3) of the EU Habitats Directive (Directive 92/43/EEC) on the Conservation of Natural Habitats and of Wild Fauna and Flora; the Planning and Development Act 2000 (as amended); and the European Communities (Birds and Natural Habitats) Regulations 2011 (S.I. No. 477/2011) (as amended) for the County Clare Heritage Plan 2024-2030. The County Clare Heritage Plan 2024-2030 (here after referred to as "the Heritage Plan") emulates the Clare County Council Corporate Vision for County Clare as outlined in the Clare County Development Plan 2023-2029¹. Heritage and Culture is at the heart of life in County Clare, where the stakeholders work in partnership with all to understand, experience and enjoy all aspects of our Heritage under the leadership of a professional responsive and progressive local government.

The Heritage Plan aims to create awareness and understanding, leading to a greater appreciation, enjoyment and ownership of our natural, cultural, built and community heritage and will optimise the unique character of County Clare's heritage.

1.2 Existing Situtation and Site Location

County Clare is situated on the west coast of Ireland, bordered by the Atlantic Ocean to the west, the Shannon Estuary to the south, Lough Derg to the east and Galway Bay to the north.

The County has a diverse topography varying from limestone pavement to the extensive upland forested areas, estuarial mudflats, high Atlantic cliffs, inland lakes and waterways and fertile plains. Much of the County is underlain with limestone which is highly permeable. Habitats and species of particular note within the County include limestone pavements, associated orchid and calcareous species rich grassland, estuarine habitats, turloughs, Lesser Horseshoe bats, Barnacle Geese and the Bottlenose Dolphin.

The Heritage Plan covers an area of 318,784 ha, with a coastline of 360km in length. The County has a population of 127,938 (2022). It has a well-developed road and rail infrastructure, an International Airport and a network of villages and large towns. It has a strong industrial base and is in close proximity to the cities of Limerick and Galway.

There are 37 Special Areas of Conservation and 10 Special Protection Areas within County Clare ranging from the coastal sites at the Cliffs of Moher to the inland sites of the East Burren Complex. There are also a multitude of small sites designated for caves and structures that support the Annex II species, Lesser Horseshoe Bats.

Figures 1.0 and **2.0** below show the locations of European Sites within 15km of the Heritage Plan boundary. In accordance with the Department of Environment, Heritage and Local Government guidance (DoEHLG, 2010), an initial distance of 15km from the County boundary was selected for consideration of European sites. This distance was deemed to be sufficient to cover all likely significant effects which may

¹ <u>https://clarecdp2023-2029.clarecoco.ie/stage3-amendments/adoption/</u>

arise from the implementation of the Heritage Plan on European sites. Full details in relation to the Qualifying Interests and conditions underpinning site integrity can be found in **Appendix A.**

Site Code	Special Areas of Conservation	Site Code	Special Protection Areas
Sites withi	n County Clare		
000014	Ballyallia Lake	004041	Ballyallia Lough
000016	Ballycullinan Lake	004005	Cliffs of Moher
002246	Ballycullinan, Old Domestic Building	004220	Corofin Wetlands
000019	Ballyogan Lough	004114	Illaunonearaun
000994	Ballyteige (Clare)	004031	Inner Galway Bay
000996	Ballyvaughan Turlough	004119	Loop Head
000020	Black Head-Poulsallagh Complex	004058	Lough Derg (Shannon)
002250	Carrowmore Dunes	004182	Mid-Clare Coast
001021	Carrowmore Point to Spanish Point	004077	River Shannon and River Fergus
001011	and Islands	001077	Estuaries
000030	Danes Hole, Poulnalecka	004168	Slieve Aughty Mountains
000032	Dromore Woods and Loughs	00.200	
001926	East Burren Complex		
000268	Galway Bay Complex		
001912	Glendree Bog		
001013	Glenomra Wood		
000036	Inagh River Estuary		
002264	Kilkee Reefs		
002319	Kilkishen House		
002318	Knockanira House		
000051	Lough Gash Turlough		
000308	Loughatorick South Bog		
002165	Lower River Shannon		
000054	Moneen Mountain		
000057	Moyree River System		
002157	Newgrove House		
002091	Newhall and Edenvale Complex		
002010	Old Domestic Building, Keevagh		
002314	Old Domestic Building, Rylane		
002245	Old Farm Buildings, Ballymacrogan		
002126	Pollagoona Bog		
000037	Pouladatig Cave	+	
000064	Poulnagordon Cave (Quin)	+	
002316	Ratty River Cave		
002310	Slieve Bernagh Bog	+	
002312	Termon Lough		
001321	Toonagh Estate		
002247	Tullaher Lough and Bog		
		C'1-	
Site Code	Special Areas of Conservation	Site Code	Special Protection Areas
Sites outsi	de of County boundary		

 Table 1 European Sites in County Clare and within a 15km of the County Boundary

002244Ardrahan Grassland004181Connemara Bog Complex002279Askeaton Fen Complex004107Coole-Garryland002285Ballinduff Turlough004142Cregganna Marsh000231Barroughter Bog004042Lough Corrib000232Caherglassaun Turlough004056Lough Corrib002294Caherglassaun Turlough004056Silevefelim to Silvermines Mountains002293Carrowbaun, Newhall and Ballylee004161Stack's to Mullaghareirk Mountains,002242Castletaylor Complex004161Stack's to Mullaghareirk Mountains,000243Clonmoylan BogImerick Hills and Mount Eagle000244Clonmoylan BogImerick Hills and Mount Eagle000252Coole-Garryland ComplexImerick Hills and Mount Eagle000215Coole-Garryland ComplexImerick Hills and Mount Eagle000216Derrycrag Wood Nature ReserveImerick Hills and Mount Eagle001275Inisheer IslandImerick Hills and Mount Eagle001281Drummin WoodImerick Hills001292Inisher IslandImerick Hills001293Gentacranaun WoodImerick Hills001294Gentacranaun WoodImerick Hills001295Inisher IslandImerick Hills001296Inisher IslandImerick Hills001297Lough CoryImerick Hills001298Kiltertan Cave (Coole)Imerick Hills002263Kiltertan Cave (Coole)Imerick Hills002264Kiltertan Cave (Coole) <t< th=""><th></th><th></th><th></th><th></th></t<>				
002295Ballinduff Turlough004142Cregganna Marsh000432Barriogone004142Kerry Head000231Barroughter Bog004042Lough Corrib000232Caherglassaun Turlough004056Lough Curtra002294Cahermore Turlough004056Silevefelim to Silvermines Mountains002293Carrowbaun, Newhall and Ballylee004161Stack's to Mullaghareirk Mountains,000242Castletaylor Complex004161Stack's to Mullaghareirk Mountains,000243Clare Glen000244Coonmoylan Bog000252Coole-Garryland Complex000263Cregg House Stables, Crusheen000174Curraghchase Woods SAC000213Derrycrag Wood Nature Reserve001432Glenstal Wood001275Inisheer Island001276Inisheer Kerve Hill001277Lough Corrib001278Kittertan Cave (Coole)001274Lough Corrib001275Lough Corrib001275Inishear Island00128Kittertan Cave (Coole)00297Lough Corrib00298Lough Corrib00299Lough Corrib002171Lough Derg, North-East Shore002181Preservell Turlough002191Roarcanalp Bog<	002244	Ardrahan Grassland	004181	Connemara Bog Complex
000432Barrigone004189Kerry Head000231Barroughter Bog004042Lough Corrib000238Caherglassaun Turlough004056Lough Cutra002294Cahermore Turlough004096Middle Shannon Callows002293Carrowbaun, Newhall and Ballylee004165Silevefelim to Silvermines Mountains, West Limerick Hills and Mount Eagle000242Castletaylor Complex004161Stack's to Mullaghareirk Mountains, West Limerick Hills and Mount Eagle000248Cloonmoylan Bog-000248Cloonmoylan Bog-000249Coonemara Bog Complex-000252Coole-Garryland Complex-000253Corle-Garryland Complex-000264Derrycrag Wood Nature Reserve-0002181Durumin Wood-001744Curraghchase Woods SAC-002181Derrycrag Wood Nature Reserve-002123Inisheer Island-002124Inisheer Island-002125Kiltartan Cave (Coole)-001276Lough Corrib-002286Kiltartan Cave (Coole)-002171Lough Corrib-002182Kiltartan Cave (Coole)-002193Lough Derg, North-Eat Shore-002194Lough Derg, North-Eat Shore-0002105Lough Cutra-002311Rosturra Wood-002325Kilterian Turlough-002331Peterswell Turlough-<		•		*
000231Barroughter Bog004042Lough Currib000238Caherglassaun Turlough004056Lough Cutra002294Cahermore Turlough004096Middle Shannon Callows002293Carrowbaun, Newhall and Ballylee004165Slievefelim to Silvermines Mountains000242Castletaylor Complex004161Stack's to Mullaghareirk Mountains, West Limerick Hills and Mount Eagle000930Clare Glen000242Coonemora Bog Complex000252Coole-Garryland Complex000174Curraghchase Woods SAC000174Curraghchase Woods SAC001428Glenstal Wood001419Gerstaranau Wood001420Gortacarnaun Wood001275Inishmaan Island001275Inishmaan Island002263Kerry Head Shoal002264Kilternan Turlough002275Lough Corrib001177Lough Corrib002284Kilternan Turlough002295Lough Cutra002206Kiltaran Cave (Coole)002217Lough Derg, North-East Shore002218Moanveanlagh Bog002217Lough Cutra002236Reserve002237Moanveanlagh Bog002238Silvermines Nootali				
000238Caherglassaun Turlough004056Lough Cutra002294Cahermore Turlough004096Middle Shannon Callows002293Carrowbaun, Newhall and Ballylee004165Slieverelim to Silvermines Mountains000242Castletaylor Complex004161Stack's to Mullaghareirk Mountains, West Limerick Hills and Mount Eagle000248Cloonmoylan Bog000248Cloonemylan Bog000248Coonemara Bog Complex000251Corle-Garryland Complex000274Curraghchase Woods SAC000174Curraghchase Woods SAC000128Glenstal Wood001432Glenstal Wood001283Gortacarnaun Wood001275Inisheer Island00174Keeper Hill000286Kiltartan Cave (Coole)00177Lough Corrib002286Kiltartan Cave (Coole)00297Lough Corrib002180Lough Corrib002281Moarweanlagh Bog002282Kilternan Turlough002283Moarweanlagh Bog002294Lough Derg, North-Eat Shore000295Noarweanlagh Bog002395Silvermines Mountains00318Reserve00318Reserve00319Silvermines Mountains003193Silvermines Mountains003193Silvermines Mountains <t< td=""><td></td><td></td><td></td><td></td></t<>				
002294Cahermore Turlough004096Middle Shannon Callows002293Carrowbaun, Newhall and Ballylee Turloughs004165Slievefelim to Silvermines Mountains000242Castletaylor Complex004161Stack's to Mullaghareirk Mountains, West Limerick Hills and Mount Eagle000930Clare Glen004161Stack's to Mullaghareirk Mountains, West Limerick Hills and Mount Eagle000243Connemara Bog Complex0002181000252Coole-Garryland Complex1000253Coole-Garryland Complex1000264Derrycrag Wood Nature Reserve10002751Derrycrag Wood Nature Reserve1001432Glenstal Wood1001143Gortaarnaun Wood1001275Inishere Island1001276Keeper Hill1001286Kiltartan Cave (Coole)1001297Lough Corrib1002117Lough Corrib1002117Lough Corrib1002117Lough Corrib1002111Lough Corrib1002121Moanveanlagh Bog1002131Moanveanlagh Bog1003131Reserve1003131Reserve1003131Reserve1003131Reserve1003131Reserve1003132Silvermines Mountains1003133Restura Vood100314Silvermines Mountains100315Silvermines Mountains<	000231		004042	
002293 002293Carrowbaun, Newhall and Ballylee Turloughs004165Slievefelim to Silvermines Mountains West Limerick Hills and Mount Eagle000930Clare Glen004161Stack's to Mullaghareirk Mountains, West Limerick Hills and Mount Eagle000930Clare Glen000248Cloonmoylan Bog000248000248Cloonmoylan Bog000252Coole-Garryland Complex000253000251Coreg House Stables, Crusheen000174Curraghchase Wood SAC000174000174Curraghchase Wood SAC000174001173Glenstal Wood001181Drummin Wood001205Inishear Island001205002125Inisheer Island001197Kerper Hill001197002263Kerry Head Shoal0002861000286001275Inishmaan Island0011971001197002284Kiltartan Cave (Coole)0012851001191002185Kiltiernan Turlough000297100140002297Lough Corrib000297100140002291Lough Cutra000297100140002351Moanveanlagh Bog00117100140000319Peterswell Turlough00117100140000319Reserve001313Rostura Wood Nature000319Silvermines Mountains002258Silvermines Mountains000319Silvermines Mountains002258Silvermines Mountains001313Rostura Wood100113100113001313Sonnagh Bog1001131001111 <td< td=""><td>000238</td><td></td><td>004056</td><td></td></td<>	000238		004056	
TurloughsImage: ComplexO04161Stack's to Mullaghareirk Mountains, West Limerick Hills and Mount Eagle000930Clare GlenImage: ComplexWest Limerick Hills and Mount Eagle000248Cloonmoylan BogImage: ComplexImage: Complex000252Coole-Garryland ComplexImage: ComplexImage: Complex000253Corleg House Stables, CrusheenImage: ComplexImage: Complex000174Curraghchase Woods SACImage: ComplexImage: Complex000174Curraghchase Woods SACImage: ComplexImage: Complex001141Durumnin WoodImage: ComplexImage: Complex0012181Drummin WoodImage: ComplexImage: Complex001123Glenstal WoodImage: ComplexImage: Complex001124Glenstal WoodImage: ComplexImage: Complex001125Inisheer IslandImage: ComplexImage: Complex00126Kerry Head ShoalImage: ComplexImage: Complex001275Lough CorribImage: ComplexImage: Complex001285Kilternan TurloughImage: ComplexImage: Complex002991Lough CorribImage: ComplexImage: Complex002011Lough CorribImage: ComplexImage: Complex002012Lough CurraImage: ComplexImage: Complex002130Moanveanlagh BogImage: ComplexImage: Complex002141Lough Derg, North-East ShoreImage: ComplexImage: Complex002151Moanveanlagh BogImage: Com	002294	, , , , , , , , , , , , , , , , , , ,	004096	Middle Shannon Callows
Image: Clare GlenWest Limerick Hills and Mount Eagle000930Clare GlenImage: Clare Glen000248Cloonmoylan BogImage: Clare Glen002034Connemara Bog ComplexImage: Clare Glen000252Coole-Garryland ComplexImage: Clare Glen000251Cregg House Stables, CrusheenImage: Clare Glen000174Curraghchase Woods SACImage: Clare Glen000174Curraghchase Woods SACImage: Clare Glen000174Curraghchase Woods SACImage: Clare Glen000173Glenstal WoodImage: Clare Glen001432Glenstal WoodImage: Clare Glen001215Inisheer IslandImage: Clare Glen001212Inishmaan IslandImage: Clare Glen001223Kerper HillImage: Clare Glen002264Kiltartan Cave (Coole)Image: Clare Glen001275Lough CorribImage: Clare Glen002171Lough CorribImage: Clare Glen002271Lough CutraImage: Clare Glen002241Lough Derg, North-East ShoreImage: Clare Glen002251Moanveanlagh BogImage: Clare Glen000319ReserveImage: Clare Glen000319ReserveImage: Clare Glen000319ReserveImage: Clare Glen001313Rostura WoodImage: Clare Glen001313Sonnagh BogImage: Clare Glen001313Sonnagh BogImage: Clare Glen001913Sonnagh BogImage: Clare Glen001913Son	002293		004165	Slievefelim to Silvermines Mountains
000248Cloonmoylan BogImage: Constant and Section and Sec	000242	Castletaylor Complex	004161	
002034Connemara Bog ComplexImage: Constant of the second se	000930	Clare Glen		
000252Coole-Garryland ComplexImage: Coole of Coole	000248	Cloonmoylan Bog		
002317Cregg House Stables, CrusheenImage: Crushease Woods SAC000174Curraghchase Woods SACImage: Crushease Woods SAC002181Derrycrag Wood Nature ReserveImage: Crushease Woods SAC002181Drummin WoodImage: Crushease Woods SAC001323Glenstal WoodImage: Crushease Woods SAC001432Glenstal WoodImage: Crushease Woods SAC001133Inisheer IslandImage: Crushease Woods SAC001275Inisheer IslandImage: Crushease Woods SAC001197Keeper HillImage: Crushease Woods SAC002263Kerry Head ShoalImage: Crushease Woods SAC002365Kiltartan Cave (Coole)Image: Crushease Woods SAC001285Kiltiernan TurloughImage: Crushease Woods SAC00297Lough CorribImage: Crushease Woods SAC002171Lough CoyImage: Crushease Woods SAC002351Moanveanlagh BogImage: Crushease Woods SAC000318Peterswell TurloughImage: Crushease Wood SAC000319ReserveImage: Crushease Wood SAC000319ReserveImage: Crushease Wood SAC001313Rosturra WoodImage: Crushease Wood SAC001313Sonnagh BogImage: Crushease Wood SAC001313Sonnagh BogImage: Crus	002034	Connemara Bog Complex		
000174Curraghchase Woods SACImage: Constant of the serve00261Derrycrag Wood Nature ReserveImage: Constant of the serve002181Drummin WoodImage: Constant of the serve001432Glenstal WoodImage: Constant of the serve001433Gortacarnaun WoodImage: Constant of the serve001755Inisheer IslandImage: Constant of the serve001275Inishmaan IslandImage: Constant of the serve002120Inishmaan IslandImage: Constant of the serve002263Kerry Head ShoalImage: Constant of the serve002264Kiltartan Cave (Coole)Image: Constant of the serve002275Lough CorribImage: Constant of the serve002297Lough CorribImage: Constant of the serve002299Lough CurraImage: Constant of the serve000206Lough Fingall ComplexImage: Constant of the serve000217Lough Derg, North-East ShoreImage: Constant of the serve000218Peterswell TurloughImage: Constant of the serve000318Peterswell TurloughImage: Constant of the serve000319ReserveImage: Constant of the serve000216River Shannon CallowsImage: Constant of the serve001333Solvermine MountainsImage: Constant of the serve001333 <t< td=""><td>000252</td><td>Coole-Garryland Complex</td><td></td><td></td></t<>	000252	Coole-Garryland Complex		
000261Derrycrag Wood Nature Reserve002181Drummin Wood001432Gienstal Wood001432Gienstal Wood002180Gortacarnaun Wood001275Inisheer Island000212Inishmaan Island001197Keeper Hill002263Kerry Head Shoal000286Kiltartan Cave (Coole)001287Lough Corrib00297Lough Corrib00217Lough Corrib00299Lough Cutra000206Lough Pingall Complex000318Peterswell Turlough00318Peterswell Turlough000319Reserve000216River Shannon Callows001313Rosturra Wood001313Sonnagh Bog001258Silvermine Mountains001215Silvermines Mountains West001913Sonnagh Bog	002317	Cregg House Stables, Crusheen		
002181Drumin Wood001432Glenstal Wood002180Gortacarnaun Wood001275Inisheer Island000212Inishmaan Island001197Keeper Hill002263Kerry Head Shoal00286Kiltartan Cave (Coole)001285Kiltiernan Turlough00297Lough Corrib00299Lough Cy002991Lough Cutra002241Lough Derg, North-East Shore000251Moanveanlagh Bog000318Peterswell Turlough000319Reserve000319Reserve000216River Shannon Callows001313Rosturra Wood002258Silvermine Mountains001913Sonnagh Bog	000174	Curraghchase Woods SAC		
001432Glenstal WoodImage: Second Secon	000261	Derrycrag Wood Nature Reserve		
OD2180Gortacarnau Wood002180Gortacarnau Wood001275Inisheer Island00212Inishmaan Island001197Keeper Hill002263Kerry Head Shoal00286Kiltartan Cave (Coole)001285Kiltiernan Turlough00297Lough Corrib00299Lough Corrib002911Lough Coy0029241Lough Derg, North-East Shore000606Lough Fingall Complex002351Moanveanlagh Bog000318Peterswell Turlough000319Reserve000216River Shannon Callows001313Rosturra Wood002258Silvermine Mountains001913Sonnagh Bog001913Sonnagh Bog	002181	Drummin Wood		
001275Inisheer IslandInishmaan Island001197Keeper HillInishmaan Island002123Kerry Head ShoalInishmaan Cave (Coole)00286Kiltartan Cave (Coole)Inishmaan Turlough001285Kiltiernan TurloughInishmaan Cave (Coole)001285Kiltiernan TurloughInishmaan Cave (Coole)001297Lough CorribInishmaan Cave (Coole)00297Lough CorribInishmaan Cave (Coole)002177Lough CorribInishmaan Cave (Coole)002199Lough CutraInishmaan Cave (Coole)002117Lough Derg, North-East ShoreInishmaan Cave (Coole)002241Lough Derg, North-East ShoreInishmaan Cave (Coole)002351Moanveanlagh BogInishmaan Cave (Coole)00318Peterswell TurloughInishmaan Cave (Coole)000319ReserveInishmaan Callows001313Rosturra WoodInishmaan Cave (Coole)002358Silvermine MountainsInishmaan Cave (Coole)001913Sonnagh BogInishmaan Cave (Coole)001913Sonnagh BogInishmaan Cave (Coole)	001432	Glenstal Wood		
000212Inishmaan IslandImited Strend001197Keeper HillImited Strend002263Kerry Head ShoalImited Strend00286Kiltartan Cave (Coole)Imited Strend001285Kiltiernan TurloughImited Strend001285Kiltiernan TurloughImited Strend00297Lough CorribImited Strend002117Lough CoyImited Strend002117Lough CoyImited Strend002291Lough Derg, North-East ShoreImited Strend002241Lough Derg, North-East ShoreImited Strend002351Moanveanlagh BogImited Strend00318Peterswell TurloughImited Strend000319ReserveImited Strend000216River Shannon CallowsImited Strend001313Rosturra WoodImited Strend002258Silvermine MountainsImited Strend001913Sonnagh BogImited Strend	002180	Gortacarnaun Wood		
001197Keeper HillImage: Constant of the second secon	001275	Inisheer Island		
002263Kerry Head ShoalImage: Coole State Sta	000212	Inishmaan Island		
000286Kiltartan Cave (Coole)Image: Constraint of the second	001197	Keeper Hill		
001285Kiltiernan TurloughImage: Construct of the system000297Lough CorribImage: Construct of the system002117Lough CoyImage: Construct of the system000299Lough CutraImage: Construct of the system002241Lough Derg, North-East ShoreImage: Construct of the system000606Lough Fingall ComplexImage: Construct of the system002351Moanveanlagh BogImage: Construct of the system000318Peterswell TurloughImage: Construct of the system000319ReserveImage: Construct of the system000216River Shannon CallowsImage: Construct of the system001313Rosturra WoodImage: Construct of the system002258Silvermine MountainsImage: Construct of the system001913Sonnagh BogImage: Construct of the system	002263	Kerry Head Shoal		
000297Lough Corrib002117Lough Coy000299Lough Cutra002241Lough Derg, North-East Shore000606Lough Fingall Complex002351Moanveanlagh Bog000318Peterswell TurloughPollnaknockaun Wood Nature000216River Shannon Callows001313Rosturra Wood000399Silvermine Mountains002258Silvermines Mountains West001913Sonnagh Bog	000286	Kiltartan Cave (Coole)		
002117Lough CoyImage: Constraint of the second secon	001285	Kiltiernan Turlough		
002117Lough CoyImage: Constraint of the second secon	000297	Lough Corrib		
002241Lough Derg, North-East Shore000606Lough Fingall Complex002351Moanveanlagh Bog000318Peterswell TurloughPollnaknockaun Wood Nature000319Reserve000216River Shannon Callows001313Rosturra Wood00039Silvermine Mountains002258Silvermines Mountains West001913Sonnagh Bog	002117	Lough Coy		
000606Lough Fingall Complex002351Moanveanlagh Bog000318Peterswell Turlough000319Peterswell Turlough000319Reserve000216River Shannon Callows001313Rosturra Wood000399Silvermine Mountains002258Silvermines Mountains West001913Sonnagh Bog	000299	Lough Cutra		
002351Moanveanlagh Bog000318Peterswell TurloughPollnaknockaun Wood Nature000319Reserve000216River Shannon Callows001313Rosturra Wood000939Silvermine Mountains002258Silvermines Mountains West001913Sonnagh Bog	002241	Lough Derg, North-East Shore		
000318Peterswell TurloughPollnaknockaun Wood Nature000319Reserve000216River Shannon Callows001313Rosturra Wood000939Silvermine Mountains002258Silvermines Mountains West001913Sonnagh Bog	000606	Lough Fingall Complex		
000318Peterswell TurloughPollnaknockaun Wood Nature000319Reserve000216River Shannon Callows001313Rosturra Wood000939Silvermine Mountains002258Silvermines Mountains West001913Sonnagh Bog	002351			
Pollnaknockaun Wood Nature000319Reserve000216River Shannon Callows001313Rosturra Wood000939Silvermine Mountains002258Silvermines Mountains West001913Sonnagh Bog	000318			
000319ReserveImage: Constraint of the sector of the				
001313Rosturra WoodImage: Constraint of the second s	000319	Reserve		
001313Rosturra WoodImage: Constraint of the second s	000216	River Shannon Callows		
000939Silvermine Mountains002258Silvermines Mountains West001913Sonnagh Bog	001313	Rosturra Wood		
002258 Silvermines Mountains West 001913 Sonnagh Bog	-	Silvermine Mountains		
001913 Sonnagh Bog	-	Silvermines Mountains West		
	-	Sonnagh Bog		

In addition to examining European sites, Natural Heritage Areas (NHAs) and proposed Natural Heritage Areas (pNHA) have also been examined. Although NHAs and pNHAs and other designated sites such as Nature Reserves, Wildfowl Sanctuaries and Ramsar sites do not form part of the European network, they often provide an important supporting role to the network, particularly when it comes to fauna species which often do not obey site boundaries.

For example, a pNHA/NHA that provides regular feeding grounds for a population of Golden Plover for which a separate site is designated as an SPA plays a role in the maintenance of the species at favourable

conservation status for that SPA. In other words, in that example, in order to protect the European network, it may also be important to protect the pNHA/NHA which provides a supporting role to it. There are however, NHAs and pNHAs that are designated for features that are not important at an international level and may not interact with the European network. There are 14 NHAs and 61 pNHAs in County Clare and 9 NHAs and 56 pNHAs within the 15km buffer of the County Boundary.

Site	Natural Heritage Areas (NHAs)	Site	proposed Natural Heritage Areas
Code		Code	(pNHAs)
Sites with	in County Clare		
000993	Ayle Lower Bog NHA	000014	Ballyallia Lake
002307	Cloonloum More Bog NHA	000015	Ballycar Lough
002400	Cragnashingaun Bogs NHA	000016	Ballycullinan Lake
000337	Doon Lough NHA	000019	Ballyogan Lough
002401	Gortacullin Bog NHA	000994	Ballyteige (Clare)
001014	Illaunonearaun NHA	000996	Ballyvaughan Turlough
002421	Lough Acrow Bogs NHA	000020	Black Head-Poulsallagh Complex
002377	Lough Atorick District Bogs NHA	001024	Caherkinallia Wood
002367	Lough Naminna Bog NHA	000022	Cahermurphy Wood
001020	Loughanilloon Bog NHA	001000	Cahiracon Wood
002442	Maghera Mountain Bogs NHA	001001	Cahircalla Wood
002439	Oysterman's Marsh NHA	001021	Carrowmore Point to Spanish Point
			and Islands
001229	Slieve Aughty Bog NHA	000239	Castle Lake
002397	Slievecallan Mountain Bog NHA	000026	Cliffs Of Moher
002402	Woodcock Hill Bog NHA	000027	Clonderalaw Bay
		001686	Cloonamirran Wood
		000028	Cloonlara House
		001004	Cloonsnaghta Lough
		000030	Danes Hole, Poulnalecka
		000050	Derrygeeha Lough
		001008	Dromoland Lough
		000032	Dromore Woods and Loughs
		000033	Durra Castle
		001926	East Burren Complex
		000200	Farrihy Lough
		002048	Fergus Estuary and Inner Shannon,
			North Shore
		001010	Fin Lough (Clare)
		000035	Fort Fergus (Ballynacally)
		000268	Galway Bay Complex
		001012	Garrannon Wood
		001912	Glendree Bog
		001013	Glenomra Wood
		001015	Gortglass Lough
		000036	Inagh River Estuary
		000038	Inchicronan Lough

Table 2 Natural Heritage Areas and proposed Natural Heritage Areas in County Clare and within a 15kmbuffer of the County Boundary

	T		
		002001	Knockalisheen Marsh
		000045	Loop Head
		001331	Lough Cleggan
		001017	Lough Cullaunyheeda
		000011	Lough Derg
		000051	Lough Gash Turlough
		000048	Lough Goller
		001714	Lough Graney Woods
		001019	Lough O'Grady
		000308	Loughatorick South Bog
		000054	Moneen Mountain
		000057	Moyree River System
		002091	Newhall and Edenvale Complex
		000061	Newpark House (Ennis)
		002010	Old Domestic Building (Keevagh)
		000062	Paradise House (Ballynacally)
		000037	Pouladatig Cave
		000064	Poulnagordon Cave (Quin)
		000065	Poulnasherry Bay
		002054	Rosroe Lough
		001911	Scattery Island
		001025	St.Senan's Lough
		001321	Termon Lough
		000070	Tullaher Lough and Bog
		000071	Turloughnagullaun
		001007	
		001007	White Strand/Carrowmore Marsh
Site Code	Natural Heritage Areas (NHAs)	Site Code	proposed Natural Heritage Areas (pNHAs)
Code	Natural Heritage Areas (NHAs) ide of County boundary	Site	proposed Natural Heritage Areas
Code		Site	proposed Natural Heritage Areas
Code Sites outs	ide of County boundary	Site Code	proposed Natural Heritage Areas (pNHAs)
Code Sites outs 002450	ide of County boundary Bleanbeg Bog NHA	Site Code 000429	proposed Natural Heritage Areas (pNHAs) Adare Woodlands
Code Sites outs 002450	ide of County boundary Bleanbeg Bog NHA	Site Code 000429	proposed Natural Heritage Areas (pNHAs) Adare Woodlands Ardagh Church, Newcastlewest
Code Sites outs 002450 001352	ide of County boundary Bleanbeg Bog NHA Bunnaruddee Bog NHA	Site Code 000429 000430	proposed Natural Heritage Areas (pNHAs) Adare Woodlands Ardagh Church, Newcastlewest (Disused)
Code Sites outs 002450 001352 002399	ide of County boundary Bleanbeg Bog NHA Bunnaruddee Bog NHA Carrigkerry Bogs NHA Cregganna Marsh NHA	Site Code 000429 000430 001427	proposed Natural Heritage Areas (pNHAs) Adare Woodlands Ardagh Church, Newcastlewest (Disused) Ballinvirick Marsh
Code Sites outsi 002450 001352 002399 000253 002379	ide of County boundary Bleanbeg Bog NHA Bunnaruddee Bog NHA Carrigkerry Bogs NHA Cregganna Marsh NHA Derryoober Bog NHA	Site Code 000429 000430 001427 001332 001425	proposed Natural Heritage Areas (pNHAs) Adare Woodlands Ardagh Church, Newcastlewest (Disused) Ballinvirick Marsh Ballylongford Bay Ballymorrisheen Marsh
Code Sites outsi 002450 001352 002399 000253 002379 002186	ide of County boundary Bleanbeg Bog NHA Bunnaruddee Bog NHA Carrigkerry Bogs NHA Cregganna Marsh NHA Derryoober Bog NHA Grageen Fen and Bog NHA	Site Code 000429 000430 001427 001332 001425 001849	proposed Natural Heritage Areas (pNHAs)Adare WoodlandsArdagh Church, Newcastlewest (Disused)Ballinvirick MarshBallylongford BayBallymorrisheen MarshBallyvorheen Bog
Code Sites outsi 002450 001352 002399 000253 002379	ide of County boundary Bleanbeg Bog NHA Bunnaruddee Bog NHA Carrigkerry Bogs NHA Cregganna Marsh NHA Derryoober Bog NHA	Site Code 000429 000430 001427 001332 001425 001849 000432	proposed Natural Heritage Areas (pNHAs) Adare Woodlands Ardagh Church, Newcastlewest (Disused) Ballinvirick Marsh Ballylongford Bay Ballymorrisheen Marsh Ballyvorheen Bog Barrigone
Code Sites outsi 002450 001352 002399 000253 002379 002186 002364	ide of County boundary Bleanbeg Bog NHA Bunnaruddee Bog NHA Carrigkerry Bogs NHA Cregganna Marsh NHA Derryoober Bog NHA Grageen Fen and Bog NHA Moycullen Bogs NHA	Site Code 000429 000430 001427 001332 001425 001849	proposed Natural Heritage Areas (pNHAs)Adare WoodlandsArdagh Church, Newcastlewest (Disused)Ballinvirick MarshBallylongford BayBallymorrisheen MarshBallyvorheen Bog
Code Sites outsi 002450 001352 002399 000253 002379 002186 002364 002361	ide of County boundary Bleanbeg Bog NHA Bunnaruddee Bog NHA Carrigkerry Bogs NHA Cregganna Marsh NHA Derryoober Bog NHA Grageen Fen and Bog NHA Moycullen Bogs NHA Moyreen Bog NHA	Site Code 000429 000430 001427 001332 001425 001849 000231 001335	proposed Natural Heritage Areas (pNHAs)Adare WoodlandsArdagh Church, Newcastlewest (Disused)Ballinvirick MarshBallylongford BayBallymorrisheen MarshBallyvorheen BogBarrigoneBarroughter BogBeal Point
Code Sites outsi 002450 001352 002399 000253 002379 002186 002364 002361	ide of County boundary Bleanbeg Bog NHA Bunnaruddee Bog NHA Carrigkerry Bogs NHA Cregganna Marsh NHA Derryoober Bog NHA Grageen Fen and Bog NHA Moycullen Bogs NHA Moyreen Bog NHA	Site Code 000429 000430 001427 001332 001425 001849 000432 000231 001335 000238	proposed Natural Heritage Areas (pNHAs)Adare WoodlandsArdagh Church, Newcastlewest (Disused)Ballinvirick MarshBallylongford BayBallylongford BayBallyvorheen MarshBallyvorheen BogBarrigoneBarroughter BogBeal PointCaherglassaun Turlough
Code Sites outsi 002450 001352 002399 000253 002379 002186 002364 002361	ide of County boundary Bleanbeg Bog NHA Bunnaruddee Bog NHA Carrigkerry Bogs NHA Cregganna Marsh NHA Derryoober Bog NHA Grageen Fen and Bog NHA Moycullen Bogs NHA Moyreen Bog NHA	Site Code 000429 000430 001427 001332 001425 001425 000432 000231 001335 000238 001429	proposed Natural Heritage Areas (pNHAs)Adare WoodlandsArdagh Church, Newcastlewest (Disused)Ballinvirick MarshBallylongford BayBallymorrisheen MarshBallyvorheen BogBarrigoneBarroughter BogBeal PointCaherglassaun TurloughCappagh Fen
Code Sites outsi 002450 001352 002399 000253 002379 002186 002364 002361	ide of County boundary Bleanbeg Bog NHA Bunnaruddee Bog NHA Carrigkerry Bogs NHA Cregganna Marsh NHA Derryoober Bog NHA Grageen Fen and Bog NHA Moycullen Bogs NHA Moyreen Bog NHA	Site Code 000429 000430 001427 001332 001425 001425 000430 001425 00132 000432 000231 001335 000238 001429	proposed Natural Heritage Areas (pNHAs)Adare WoodlandsArdagh Church, Newcastlewest (Disused)Ballinvirick MarshBallylongford BayBallyworrisheen MarshBallyvorheen BogBarrigoneBarroughter BogBeal PointCaherglassaun TurloughCappagh FenCashen River Estuary
Code Sites outsi 002450 001352 002399 000253 002379 002186 002364 002361	ide of County boundary Bleanbeg Bog NHA Bunnaruddee Bog NHA Carrigkerry Bogs NHA Cregganna Marsh NHA Derryoober Bog NHA Grageen Fen and Bog NHA Moycullen Bogs NHA Moyreen Bog NHA	Site Code 000429 000430 001427 001332 001425 001425 000432 000231 001335 000238 001429	proposed Natural Heritage Areas (pNHAs)Adare WoodlandsArdagh Church, Newcastlewest (Disused)Ballinvirick MarshBallylongford BayBallyworrisheen MarshBallyvorheen BogBarrigoneBarroughter BogBeal PointCaherglassaun TurloughCashen River EstuaryCastleconnell (Domestic Dwelling,
Code Sites outsi 002450 001352 002399 000253 002379 002186 002364 002361	ide of County boundary Bleanbeg Bog NHA Bunnaruddee Bog NHA Carrigkerry Bogs NHA Cregganna Marsh NHA Derryoober Bog NHA Grageen Fen and Bog NHA Moycullen Bogs NHA Moyreen Bog NHA	Site Code 000429 000430 001332 001427 001332 001425 001425 001332 001332 001425 001332 001335 000231 001335 001429 001340	proposed Natural Heritage Areas (pNHAs)Adare WoodlandsArdagh Church, Newcastlewest (Disused)Ballinvirick MarshBallylongford BayBallylongford BayBallyvorheen MarshBallyvorheen BogBarrigoneBarroughter BogBeal PointCaherglassaun TurloughCappagh FenCashen River EstuaryCastleconnell (Domestic Dwelling, Occupied)
Code Sites outsi 002450 001352 002399 000253 002379 002186 002364 002361	ide of County boundary Bleanbeg Bog NHA Bunnaruddee Bog NHA Carrigkerry Bogs NHA Cregganna Marsh NHA Derryoober Bog NHA Grageen Fen and Bog NHA Moycullen Bogs NHA Moyreen Bog NHA	Site Code 000429 000430 001427 001332 001425 001425 001332 001425 001332 001332 000231 001335 000238 001340 000433 000433	proposed Natural Heritage Areas (pNHAs)Adare WoodlandsArdagh Church, Newcastlewest (Disused)Ballinvirick MarshBallylongford BayBallylongford BayBallyvorheen MarshBallyvorheen BogBarrigoneBarroughter BogBeal PointCaherglassaun TurloughCappagh FenCastleconnell (Domestic Dwelling, Occupied)Castletaylor Complex
Code Sites outsi 002450 001352 002399 000253 002379 002186 002364 002361	ide of County boundary Bleanbeg Bog NHA Bunnaruddee Bog NHA Carrigkerry Bogs NHA Cregganna Marsh NHA Derryoober Bog NHA Grageen Fen and Bog NHA Moycullen Bogs NHA Moyreen Bog NHA	Site Code 000429 000430 001427 001332 001425 001425 001425 001332 001425 001425 001332 001425 001332 000231 001335 000238 001429 001340 000433 000242 000930	proposed Natural Heritage Areas (pNHAs)Adare WoodlandsArdagh Church, Newcastlewest (Disused)Ballinvirick MarshBallylongford BayBallymorrisheen MarshBallyvorheen BogBarroughter BogBarroughter BogBeal PointCaherglassaun TurloughCappagh FenCashen River EstuaryCastleconnell (Domestic Dwelling, Occupied)Castletaylor ComplexClare Glen
Code Sites outsi 002450 001352 002399 000253 002379 002186 002364 002361	ide of County boundary Bleanbeg Bog NHA Bunnaruddee Bog NHA Carrigkerry Bogs NHA Cregganna Marsh NHA Derryoober Bog NHA Grageen Fen and Bog NHA Moycullen Bogs NHA Moyreen Bog NHA	Site Code 000429 000430 001427 001332 001425 001425 001425 001332 001425 001425 001332 001425 001332 000231 001335 000238 001429 001340 000433 000242 000930 000929	proposed Natural Heritage Areas (pNHAs)Adare WoodlandsArdagh Church, Newcastlewest (Disused)Ballinvirick MarshBallylongford BayBallyworrisheen MarshBallyvorheen BogBarrigoneBarroughter BogBeal PointCaherglassaun TurloughCashen River EstuaryCastleconnell (Domestic Dwelling, Occupied)Clare GlenClareen Lough
Code Sites outsi 002450 001352 002399 000253 002379 002186 002364 002361	ide of County boundary Bleanbeg Bog NHA Bunnaruddee Bog NHA Carrigkerry Bogs NHA Cregganna Marsh NHA Derryoober Bog NHA Grageen Fen and Bog NHA Moycullen Bogs NHA Moyreen Bog NHA	Site Code 000429 000430 001332 001427 001332 001425 001425 001332 001425 001425 001332 001425 001340 000231 001335 000238 001429 001340 000433 000242 000930 000929 000248	proposed Natural Heritage Areas (pNHAs)Adare WoodlandsArdagh Church, Newcastlewest (Disused)Ballinvirick MarshBallylongford BayBallyvorheen MarshBallyvorheen Bog BarrigoneBarroughter Bog Beal PointCaherglassaun Turlough Cappagh FenCashen River Estuary Castleconnell (Domestic Dwelling, Occupied)Castletaylor Complex Clare GlenClareen Lough Cloonmoylan Bog
Code Sites outsi 002450 001352 002399 000253 002379 002186 002364 002361	ide of County boundary Bleanbeg Bog NHA Bunnaruddee Bog NHA Carrigkerry Bogs NHA Cregganna Marsh NHA Derryoober Bog NHA Grageen Fen and Bog NHA Moycullen Bogs NHA Moyreen Bog NHA	Site Code 000429 000430 001332 001427 001332 001425 001425 001332 001425 001425 001332 001335 000231 001335 000238 001340 000433 000242 000930 000929 000248 002034	proposed Natural Heritage Areas (pNHAs)Adare WoodlandsArdagh Church, Newcastlewest (Disused)Ballinvirick MarshBallylongford BayBallylongford BayBallyvorheen BogBarrigoneBarroughter BogBeal PointCaherglassaun TurloughCashen River EstuaryCastleconnell (Domestic Dwelling, Occupied)Castletaylor ComplexClare GlenCloonmoylan BogConnemara Bog Complex
Code Sites outsi 002450 001352 002399 000253 002379 002186 002364 002361	ide of County boundary Bleanbeg Bog NHA Bunnaruddee Bog NHA Carrigkerry Bogs NHA Cregganna Marsh NHA Derryoober Bog NHA Grageen Fen and Bog NHA Moycullen Bogs NHA Moyreen Bog NHA	Site Code 000429 000430 001332 001427 001332 001425 001425 001332 001425 001425 001332 001425 001340 000231 001335 000238 001429 001340 000433 000242 000930 000929 000248	proposed Natural Heritage Areas (pNHAs)Adare WoodlandsArdagh Church, Newcastlewest (Disused)Ballinvirick MarshBallylongford BayBallyvorheen MarshBallyvorheen Bog BarrigoneBarroughter Bog Beal PointCaherglassaun Turlough Cappagh FenCashen River Estuary Castleconnell (Domestic Dwelling, Occupied)Castletaylor Complex Clare GlenClareen Lough Cloonmoylan Bog

	000261	Derrycrag Wood Nature Reserve
	000931	Derrygareen Heath
	001030	Dromore and Bleach Loughs
	001850	Dromsallagh Bog
	000932	Fiagh Bog
	001267	Furbogh Wood
	001431	Glenastar Wood
	001432	Glenstal Wood
	001433	Gorteennamrock
	001275	Inisheer Island
	000212	Inishmaan Island
	000435	Inner Shannon Estuary - South Shore
	001197	Keeper Hill
	000286	Kiltartan Cave (Coole)
	001285	Kiltiernan Turlough
	001995	Lough Avan
	000297	Lough Corrib
	000299	Lough Cutra
	000606	Lough Fingall Complex
	000650	Lough Ourna
	000438	Loughmore Common Turlough
	000374	Moanveanlagh Bog
	000653	Newchapel Turlough
	000318	Peterswell Turlough
	000320	Pollduagh Cave, Gort
	000319	Pollnaknockaun Wood Nature Reserve
	000216	River Shannon Callows
	001313	Rosturra Wood
	000939	Silvermine Mountains
	001996	Skoolhill
	001913	Sonnagh Bog
	000941	Spring Park Wetlands
	001436	Sturamus Island
	001386	Tarbert Bay
	000439	Tory Hill
	000943	Willsborough Esker

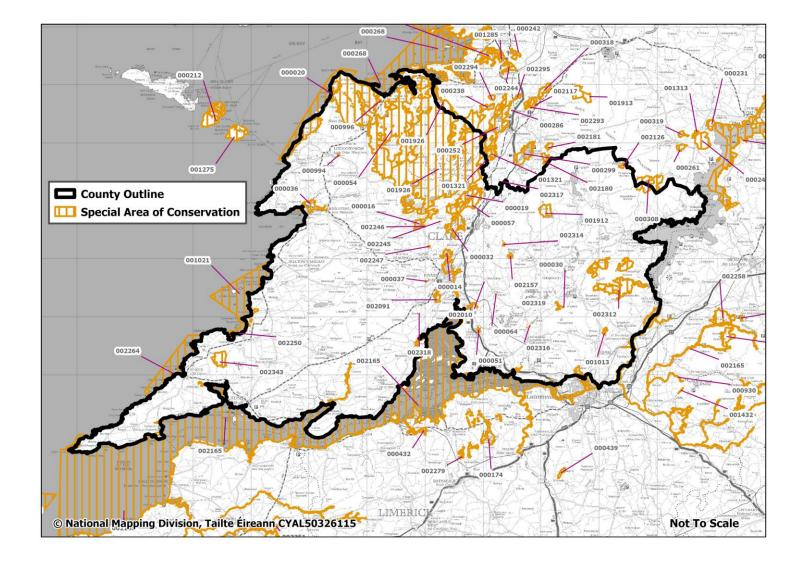


Figure 1 SACs within 15km of the Heritage Plan boundary.

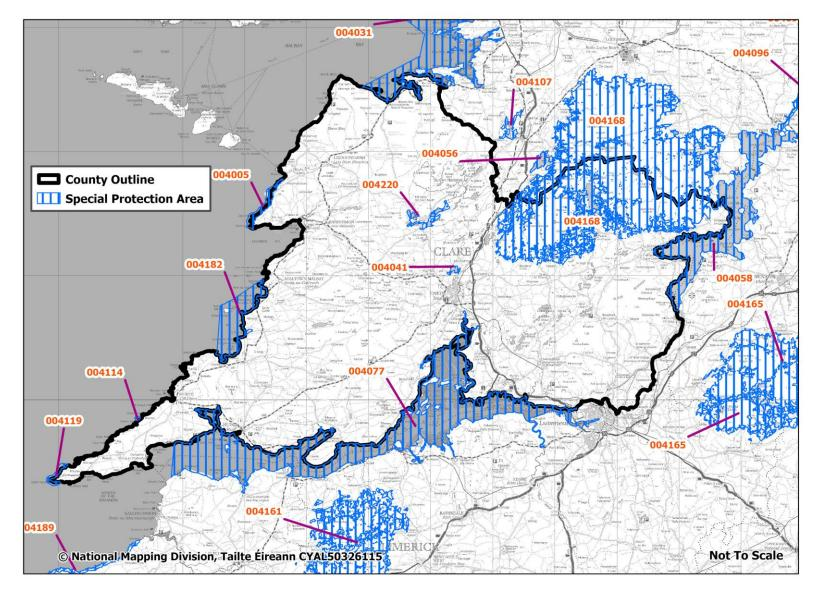


Figure 2 SPAs within 15km of the Heritage Plan boundary.

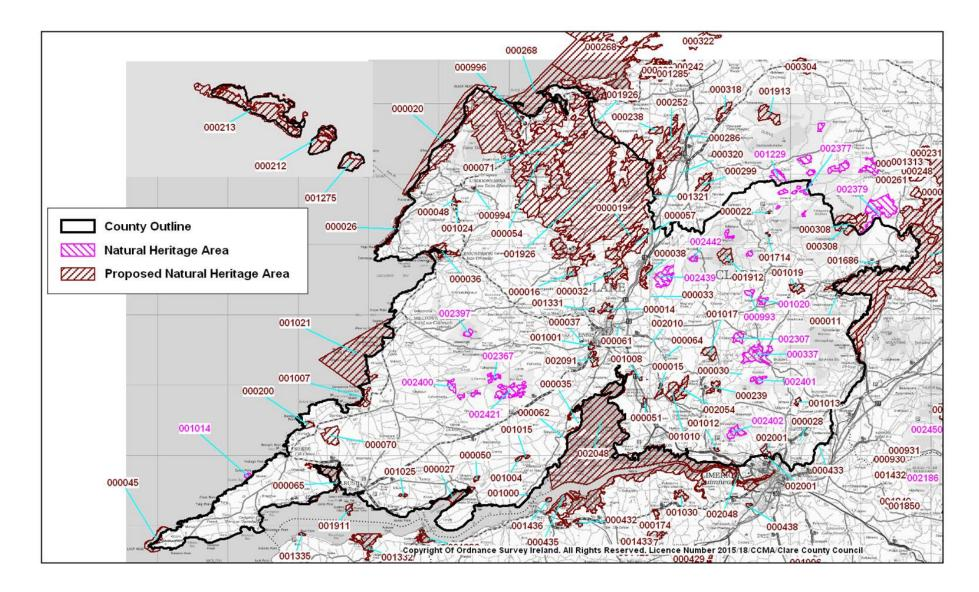


Figure 3 NHAs and pNHAs within 15km of the Heritage Plan boundary.

1.3 Legislative Context

The Council Directive 92/43/EEC on the Conservation of Natural Habitats and of Wild Fauna and Flora, better known as "The Habitats Directive", provides legal protection for habitats and species of European importance. Articles 3 to 9 provide the legislative means to protect habitats and species of Community Interest through the establishment and conservation of an EU-wide network of sites known as Natura 2000. The Habitats Directive is transposed in Ireland by the European Communities (Birds and Natural Habitats) Regulations, 2011 (S.I. 477) (hereafter referred to as the Habitats Regulations) and Part XAB of the Planning and Development (Amendment) Act 2010.

Articles 6(3) and 6(4) of the Habitats Directive set out the decision-making tests for plans and projects likely to affect European Sites (Annex 1.1). Article 6(3) establishes the requirement for Appropriate Assessment:

Any plan or project not directly connected with or necessary to the management of the (European) site but likely to have a significant effect thereon, either individually or in combination with other plans or projects, shall be subjected to appropriate assessment of its implications for the site in view of the site's conservation objectives. In light of the conclusions of the assessment of the implications for the site and subject to the provisions of paragraph 4, the competent national authorities shall agree to the plan or project only after having ascertained that it will not adversely affect the integrity of the site concerned and, if appropriate, after having obtained the opinion of the general public.

Article 6(4) states:

"If, in spite of a negative assessment of the implications for the site and in the absence of alternative solutions, a plan or project must nevertheless be carried out for imperative reasons of overriding public interest, including those of a social or economic nature, Member States shall take all compensatory measures necessary to ensure that the overall coherence of the Natura 2000 is protected. It shall inform the Commission of the compensatory measures adopted. Where the site concerned hosts a priority natural habitat type and/or a priority species the only considerations which may be raised are those relating to human health or public safety, to the beneficial consequences of primary importance for the environment or, further to an opinion from the Commission to other imperative reasons of overriding public interest."

2.0 Assessment Methodology

2.1 Formal guidance

The AA process has taken account of guidance contained in the following documents:

- Appropriate Assessment of Plans and Projects in Ireland Guidance for Planning Authorities. (Department of Environment, Heritage and Local Government, 2010 revision).
- Appropriate Assessment under Article 6 of the Habitats Directive: Guidance for Planning Authorities. Circular NPWS 1/10 and PSSP 2/10.

- Assessment of Plans and Projects Significantly Affecting Natura 2000 sites: Methodological Guidance on the Provisions of Article 6(3) and (4) of the Habitats Directive 92/43/EEC (European Commission Environment Directorate-General, 2001); hereafter referred to as the EC Article 6 Guidance Document. The guidance within this document provides a nonmandatory methodology for carrying out assessments required under Article 6(3) and (4) of the Habitats Directive.
- Managing Natura 2000 Sites: The Provisions of Article 6 of the Habitat's Directive 92/43/EEC (EC Environment Directorate-General, 2000); hereafter referred to as MN2000. Note that a revised version of this Guidance is due to for publication in 2016 and will be taken into account once published and as appropriate at the Part 8 application stage.
- Guidance Document on Article 6(4) of the 'Habitats Directive' 92/43/EEC. Clarification of the Concepts of Alternative Solutions, Imperative Reasons of Overriding Public Interest, Compensatory Measures, Overall Coherence. Opinion of the European Commission (European Commission, January 2007).
- Guidelines for Good Practice Appropriate Assessment of Plans Under Article 6(3) Habitats Directive (International Workshop on Assessment of Plans under the Habitats Directive, 2011);
- Communication from the Commission on the precautionary principle. European Commission (2000).
- European Communities (Birds and Natural Habitats) Regulations 2011. S.I. No. 477 of 2011 (as amended)
- Appropriate Assessment Screening for Development Management; OPR Practice Note PN01; Office of the Public Regulator, 2021

2.2 Sources of Information Used

Information relied upon included the following information sources, which included maps, ecological and water quality data:

- Draft County Clare Heritage Plan 2024 2030
- Survey of Trees in Towns and Villages of County Clare, Nicholas de Jong Associates, 2015
- Waterways Corridor Studies <u>http://www.heritagecouncil.ie/uiscebhealai-intire/foilseachain/waterways-corridor-studies/?L=3</u>
- Ordnance Survey of Ireland mapping and aerial photography available from <u>www.osi.ie;</u>
- Online data available on European sites as held by the National Parks and Wildlife Service (NPWS) from <u>www.npws.ie;</u>
- GIS based ecological datasets held by the NPWS (e.g. habitat datasets, Freshwater Pearl Mussel, Molluscs, Marsh fritillary, Otter and Bottlenose dolphin);
- GIS based ecological datasets held by Clare County Council;
- Information on land-use zoning from the online mapping of the Department of the Environment, Community and Local Government<u>http://www.myplan.ie/en/index.html</u>;
- Information on water quality in the area available from EPA Maps
- Information on the International River Basin District from <u>Guide to the Water Framework</u> <u>Directive - Catchments.ie - Catchments.ie</u>

- Information on soils, geology and hydrogeology in the area available from www.gsi.ie;
- Information on the status of EU protected habitats and species in Ireland (National Parks and Wildlife Service, 2019);
- Information on the conservation status of birds in Ireland (Colhoun and Cummins, 2013);
- Birds of Conservation Concern in Ireland 2020-2026
- Clare County Development Plan 2024 2030 Natura Impact Report
- Draft Climate Action Plan 2024 2029 Natura Impact Report
- All Ireland Pollinator Plan 2021 2025

2.3 Screening Methodology

The function of the Screening exercise is to identify whether the Heritage Plan will have a likely significant effect on European Sites. In this context "likely" refers to the presence of doubt regarding the absence of significant effects (ECJ case C-127/02) and "significant" means not trivial or inconsequential but an effect that has the potential to undermine the site's conservation objectives (English Nature, 1999; ECJ case C-127/02 &). In other words, any effect that compromises the integrity of a site and interferes with achieving the conservation objectives for the site would constitute a significant effect.

The nature of the likely interactions between the Heritage Plan and the integrity of the associated European sites will depend upon the sensitivity of the SPAs special conservation interests (SCIs) and the SAC Qualifying Interest Features to potential impacts arising from the Heritage Plan; the current conservation status of the SPA and its SCIs and the SAC and it's QIs; and any likely changes to key environmental indicators (e.g. habitat structure; vegetation community) that underpin the conservation status of the European sites, in combination with other plans and projects. Please refer to **Appendix A** for a synopsis of the Qualifying Interest Features and the Special Conservation Interests together with the environmental and ecological conditions that maintain the condition of these features.

This Screening exercise has been undertaken with reference to respective National and European guidance documents: Appropriate Assessment of Plans and Projects in Ireland (2010) and Assessment of Plans and Projects Significantly Affecting Natura 2000 sites – Methodological Guidance of the Provisions of Article 6(3) and (4) of the Habitats directive 92/43/EEC and recent European and National case law (ECJ C-258/11 & High Court case ref 2014-320-JR). The following guidance documents were also of relevance during this Screening Assessment:

- The Habitats Regulations; A guide for competent authorities. Environment and Heritage Service, Sept 2002.
- Managing Natura 2000 Sites The provisions of Article 6 of the Habitats directive 92/43/EEC.
 European commission (2000). (To be referred to as MN 2000).
- Guidance on Article 6(4) of the Habitats Directive 92/43/EEC Clarification of the Concepts
 of: Alternative Solutions, Imperative reasons of Overriding Public Interest, Compensatory
 Measures, Overall coherence, Opinion of the Commission. European Commission (2007).

The EC (2001) guidelines outline the stages involved in undertaking a Screening exercise of a plan or project that has the potential to have likely significant effects on European Sites. The methodology adopted for this Screening exercise is informed by these guidelines and was undertaken in the following stages:

- 1. Describe the project and determine whether it is necessary for the conservation management of European Sites;
- 2. Identify European Sites likely to be influenced by the project;
- 3. Screen the project against established assessment criteria to determine if it has the potential to affect European Sites; and
- 4. Identify other plans or projects that, in combination with the project, have the potential to affect European Sites.

2.4 Brief Description of the Heritage Plan

The County Clare Heritage Plan 2024 - 2030 sets out seven key focus areas as follows:

- Focus Area 1. Its How you Tell Them
- Focus Area 2. Looking Back/Moving Forward
- Focus Area 3. Life is for Living
- Focus Area 4. Changing Times
- Focus Area 5. Sounds Wonderful
- Focus Area 6. Keeping Track
- Focus Area 7. Light Spark, See the Light

The Plan identifies a series of actions under each with the intention to advance integrated conservation efforts, promotion of awareness, to drive community engagement, and foster a holistic approach to heritage management, ensuring that the tapestry of Clare's past is woven seamlessly in the fabric of its future.

The County Clare Heritage Plan 2024-2030 sets out how Clare County Council, in association with other stakeholders, will identify, manage, and conserve heritage for the benefit of all. The County Clare Heritage Plan 2024 - 2030 will collect and make available heritage information and raise awareness through education initiatives and acquire knowledge through surveys and research. It will inform public policy on heritage and support the strategic and integrated management of heritage at a local level.

The County Clare Heritage Plan 2024 - 2030 gives a general background to the heritage of County Clare, including statistics on the County, in addition to details of other relevant plans and strategies. Outlined in the Heritage Plan are details of how the plan will be delivered, including detail on the timelines, finance, partners, monitoring and evaluation.

The context for the Clare Heritage Plan 2024-2030 is set out in the following policy documents, the National Heritage Plan – *Heritage Ireland 2030*, the *draft 3rd National Biodiversity Action Plan* (2017) and

the *Heritage Council Strategy 2012-2016,* in addition to the draft *Culture 2025, A Framework Policy to 2025* driven by the *Creative Ireland Programme 2017-2022.*






Figure 4.0 National Heritage Plan

Figure 5.0 Heritage Council Strategic Plan 2023 - 2028

The County Clare Heritage Plan 2024-2030 has been prepared in consultation with the people of County Clare together with all relevant government departments, local interest groups, committees, and statutory bodies with an interest in the heritage of County Clare. The plan aims to identify priorities for action, establish a framework for the management of heritage at local level and increase awareness, appreciation, and enjoyment of our heritage for all. It sets 8 overarching Objectives under which sit 41 actions to be undertaken over a 6-year period in relation to Clare's natural and cultural heritage under the following eight overall themes.

The Heritage Plan comprises of the following sections.

Part 1 – Introduction

Part 2 – Vision and Key Focus Areas

Part 3 – Implementation Outcomes, Monitoring and Evaluation

2.5 Description of European Sites

The DoEHLG guidance (2009) identified that the Appropriate Assessment screening stage of a plan or project should consider the following European sites:

- Any European site within or adjacent to the plan or project area
- Any European site within the likely zone of impact of the plan or project. This is dependent on the nature and scale of the plan, within 15km generally recommended for plans, but potentially much less for projects.
- Any European site that is more than 15km from the plan or project area, but may potentially be impacts upon, for example, through a hydrological connection.

This section identifies the European Sites within the likely zone of impact of the Heritage Plan. For plans an initial 15km zone of influence (NPWS-DAHG)² is recommended. For projects, the distance could be much less than 15km, and in some cases less than 100m, but this must be evaluated on a case-by-case basis with reference to the nature, size and location of the project, and the sensitivities of the ecological receptors together with the potential for in combination effects.

European Sites that are more than 15km from the Heritage Plan boundary may have to be considered. For example, in the case of sites with water dependent habitats or species and where a proposal could affect water quality or quantity it may be necessary to consider the full extent of the upstream and/or downstream catchment.

For the proposed Heritage Plan, a 15km buffer zone of the county boundary has been used as the appropriate zone of influence. This takes into consideration designated sites which are located within the wider area/county including those with a hydrological connection.

² European Sites that are more than 15km from the proposal may have to be considered. For example, in the case of sites with water dependent habitats or species and where a proposal could affect water quality or quantity it may be necessary to consider the full extent of the upstream and/or downstream catchment.

3.0 Assessment of Likely Effects

3.1 Likely direct, indirect or secondary impacts of the project on a European site

Any likely direct, indirect or secondary impacts of the actions associated with the proposed Heritage Plan, both alone and in combination with other plans or projects, on European Sites by virtue of the following criteria were considered: size and scale, land-take, distance from the European Site or key features of the site, resource requirements, emissions, excavation requirements, transportation requirements and duration of construction, operation, decommissioning. These impacts are presented in **Table 3.0**

X = No potential for significant effects

√= Potential for significant effects

Table 3 Assessment of the Likely Significant Effects of implementing the Draft County Clare Heritage Plan 2024-2030

Key Focus Areas	Potential likely significant direct, indirect or secondary impacts of the actions arising from the Heritage Plan on European sites								
	Size and scale	Land-take	Distance from the Natura 2000 site or key feature of the Site	Resource Requirements	Emissions	Excavation Requirements	Transportation Requirements	Duration of Construction, Operation, Decommissioning.	Comment/Assessment
Its How you tell them. Stories and narratives form the bedr	rock of a c	community's cultu	ural identity. Conveying these tales	s can be as crucial as the st	ories themselves v	which are an evolving st	tory of both the peopl	e and place of County Clare.	
Objective 1: Support collaborative h	eritage p	rojects that will id	dentify the untold and lesser-know	wn stories of County Clare	and help to find w	ays to better share and	tell these stories.		
1.1 Facilitate a collaborative approach to further enhance the experience of lesser-known heritage in the County by developing a pilot project on stories around specific theme(s), for example the royal sites of Clare and the bicentennial of Catholic Emancipation, with the aim of promoting a county-wide network of new heritage experiences.	x	X	X	X	X	X	X	X	This action will serve to promote heritage across the county in particular areas of heritage which have historically not been afforded significant attention.
1.2 Develop a toolkit to help communities to connect with their local heritage including untapped heritage assets and provide them with the know-how to find out more and to explore the local stories that contribute to that heritage and their local community and place.	x	×	×	x	x	x	x	x	Similar to Action 1.1 this action will serve to promote heritage across ou communities and encourage the exploration of lesser known facts of loca heritage.
1.3 Continue to develop the Clare Community Archive Network including digital text/image/audio resource pool to capture the unique heritage of County Clare, for example, our untold stories.	X	X	X	X	X	X	X	X	This Action wil promote the preservation of ou Heritage for future generations through the digital capturing and archiving of such important and historical artefacts.
Looking Back/Moving Forward Valuing the past, navigating the futu	ure and m	nanaging change							
2.1 Celebrate food culture in County Clare in collaboration with traditional food growers and artisan food producers to promote	x	X	X	X	X	X	X	X	This Action is seen as a positive and will ensure the Heritage of our food culture is

								1	r
food heritage in county Clare, by									retained for future
identifying traditional foods,									generations.
cooking and growing methods, and									
how these have evolved and									
influence modern day cuisine.									
2.2 Maximise opportunities to	Х	Х	x	x	Х	X	Х	x	
deliver on heritage funding									
programmes including the									
Community Monuments Fund,									
Built Heritage Investment Scheme									
and Structures at Risk Fund to									
promote heritage-led regeneration									
and public realm enhancement									
initiatives.									
2.3 Engage a Community	Х	$\mathbf V$ - there may	X	X	Х	${f v}$ - there may be	X	x	As there is insufficient
Archaeologist to provide		be potential				potential for impacts			geographic specificity
archaeological expertise and		for impacts				associated with any			to permit complete
advice, and to promote		associated				practical elements			assessment at this
archaeology in the community		with any				involving excavations			plan level, impacts are
through targeted initiatives which		practical				within or adjacent to			better avoided, and
promote practical engagement in		elements				European sites.			proposals assessed at
archaeological excavation, such as		involving				Laropean sites			the project stage in
a programme for schools to		excavations							relation to any
provide opportunities for young		Excavations							proposed excavations
people to participate.									associated with
									practical elements. All
									proposals must be
									screened to ensure
									that impacts can be
									avoided or mitigated
									when informed by
									site-specific data. This
									should be undertaken
									in compliance with the
									Clare County
									Development Plan
			×						(CDP) Objective 3.3.
2.4 Establish an interdepartmental	X	x	x	X	х	X	Х	x	
group within Clare County Council									
to share information to identify									
and maximise funding									
opportunities for heritage related									
projects.									
2.5 Develop a Heritage	Х	X	x	X	Х	X	X	x	Links with Action 1.2
Identification Toolkit to enable									which has a positive
local communities to identify, map									effect overall.
and record all facets of heritage in									
-									
their local area.									
2.6 To advise on the sustainable	Х	x	x	X	х	X	Х	x	
management of the heritage sites									
in the ownership of Clare County									

Council to ensure the visitor									
experience is of an authentic									
representation of the life and place									
of the county.									
2.7 To seek an approach to	X	X	x	X	X	X	X	x	This will allow for a
progress the Burren as a World									coherent and
Heritage site in partnership with all									sustainable approach
interested parties and relevant									to the designation of
									the Burren as a World
organisations									
									Heritage Site ensuring
									that the protection of
									European Sites is
									adhered to in line with
									the Birds and Natural
									Habitats Regulations
									and the Habitats
									Directive.
Life is for Living									
Engaging with heritage every day									
3.1 To work with communities to	X	X	X	X	X	X	X	X	
review and record local heritage									
assets within settlements and									
other areas in the county.									
3.2 Develop an accessibility audit	V	V	V	V	V		X	x	While the audit itself
template as a resource for									won't lead to the
communities to identify									potential for
accessibility issues around local									significant effects the
									-
heritage assets and explore									various solutions
potential solutions. For example,									proposed in terms of
the need for a conservation									accessibility could lead
management plan to identify									to significant effects.
possible ways to overcome									Applicants will need to
accessibility issues.									ensure compliance
									with CDP Objective
									3.3. with respect to
									Screening for
									Appropriate
									Assessment.
3.3 To support the implementation	Х	X	X	X	X	X	X	X	This Action will serve
of county wide studies including									to meet the
natural heritage sites e.g. pNHAs to									requirements of CDP
inform an ecological network map									Objective 15.5 with
of the County.									respect to Natural
									Heritage Areas (NHAs)
									and proposed Natural
									Heritage Areas
									(pNHAs).
2.4 To provide digital OD codes at	v	X	×	X	v	X			
3.4 To provide digital QR codes at		^	X	^	x	^	x	X	The placement of QR
sites of heritage significance with a									codes should be
view to promoting responsible									undertaken on
tourism activities within sensitive									existing signage or

landscapes and to highlight biodiversity protection within these areas. This will take the form of installing QR codes at key discreet locations along the Atlantic coastline and Burren landscape e.g 'How you can help our Environment' and Leave No Trace.									posts to ensure there is no risk of significant effects on European Sites. Where new signage is necessary or cannot be avoided adherence to CDP Objective 3.3 will be required with respect to Screening for Appropriate Assessment.
3.5 Support cultural and natural heritage education, awareness and outreach programmes with regard to ancient woodlands in the county. This can be achieved fostering strong partnerships with key stakeholder conservation groups around native woodland conservation and protection.	x	x	x	x	x	X	x	x	
3.6 Continue to develop an integrated Heritage Network in the county through the use of branding, technology, interpretation and communications.	х	X	X	X	x	X	X	X	Aligns with Action 2.5 in terms of highlighting the importance of and curating records of our valuable heritage across the county.
3.7 Prepare an E-Magazine ' <i>Heritage Matters</i> ' which celebrates Clare heritage initiatives, promotes engagement and participation and provides a resource to find out more about what is happening in the local and wider world of heritage in the county.	X	X	X	X	X	X	X	x	
3.8 Work with cross-functional departments within the local authority to promote awareness of heritage and biodiversity through the delivery of training and expert guidance.	X	x	x	X	X	X	x	x	
3.9 Support town centre regeneration and public realm initiatives which will promote renovation of vacant buildings and in doing so to ensure the protection and enhancement of heritage within towns and villages.	x	x	x	X	x	X	x	x	The Action seeks to "support" town centre and public realm regeneration which in itself will not lead to significant effects however those

									overseeing the works associated with these initiatives must ensure compliance with CDP Objective 17.7 Town and Village Centre Vacancy and 17.9 Lands Identified as Areas On Which the Vacant Site Levy can apply.
Changing Times					, ,.				
Heritage is fragile and needs consta and adapt is essential. There is a new	-			-		-		-	the ability to be resilient
4.1 Promote the use of new technology and digital innovation in all heritage related activities, initiatives, projects and programmes.	-	X	X	X	X	X	X	X	No potential for significant effects to arise.
4.2 Protect and enhance the heritage of the county by creating community awareness through active engagement, education, training, information sharing, publications, signage and events and through working with stakeholders.	x	X	X	X	X	x	x	x	
4.3 To explore opportunities for developing initiatives that promote sustainable access to local heritage sites through the use of digital technology and the development of a digital interpretation network of local heritage sites.	x	x	x	x	x	x	x	x	
4.4 Research sites of high cultural and natural conservation value along the Clare coast to fully understand the implications of climate change and sea level rise and the potential approaches to mitigation, adaptation and building resilience, with an initial focus on the area of the Loop Head Peninsula Decarbonisation Zone.	X	X	X	x	x	x	x	X	
4.5 Prioritise vulnerable heritage sites that are identified as being most at risk and determine key actions for their protection	x	x	X	x	x	x	x	x	

			- 1						
through the preparation of									
Conservation Management Plans.									
4.6 Raise awareness of the impacts	X	x	X	×	X	x	X	X	
of climate change on heritage and									
the role natural heritage, such as									
wetlands, bogs, trees, can play in									
helping to address these impacts.									
Sounds Wonderful	I		I	I	l	1		1	
Clare's musical and oral heritage is	unparalle	led. It is a gate	way to the past which fo	ocuses on individual experienc	es and reflects historica	al, political and social	l changes as well as the e	volution of County Clare	e's unique identity and sense of place
5.1 To promote the opportunities	T	X	X	x	X	X	X	X	
to celebrate local culture in all its									
forms through local heritage									
initiatives e.g., live performances									
at heritage sites, social and cultural									
events at CCC managed heritage									
sites including Bunratty Castle and									
Folk Park, Vandeleur Gardens and									
the Cliffs of Moher.									
5.2 Explore the potential of	x	X	X	X	X	x	X	X	
developing a 'Sounds of County		^		~	^	^	^	^	
Clare' initiative to capture iconic									
sights and sounds of the county									
including music, sounds of nature									
and folklore, in collaboration with									
organisations e.g. Cuimhneamh an									
Chláir and the Oral History Centre									
MIRR (MIC).									
5.3 Promote the integration of the	x	X	x	X	X	x	x	x	
Irish language into heritage		^	^	^	^	^	^	^	
initiatives, for example by using									
local words, sayings and placenames.									
•	v	v	v	Y	v	v	v	v	
5.4 Support communities in the		X	X	X	X	x	X	X	
collection and preservation of their									
unique intangible cultural heritage									
including oral history, folklore and									
placenames, and in raising									
awareness of this unique heritage									
asset and to support collaboration									
in opportunities with relevant expertise to facilitate community									
capacity building and to promote									
participation in iCAN.									
Keeping Track									
Linking the past to the present, an			re, is priceless. Our herit	tage carries memories and te	stimonies, knowledge (and ideas in ways th	nat are vivid, moving and	real, and lay the found	aations for conversations and bett
understanding between and within	-	1		I	I .		I .		I
6.1 To broaden the reach of the	X	X	X	X	X	X	X	X	

6.1 To broaden the reach of the	Х	X	X	Х	Х	Х	Х	Х	
Clare Community Heritage									
Network by working with heritage									
groups and local communities to									

participate in iCAN to build local									
capacity to contribute material to									
the county heritage repository,									
such as audio, photographs,									
research, data collection, surveys									
and inventories. Information									
collected will be used to inform and									
guide future heritage initiatives.									
6.2 Create a map-based database	х	x	x	Х	X	X	X	X	
that identifies traditional skills and	^		^	^	^	^	^	*	
craftspeople in the county to									
promote responsible, locally									
sourced, conservation and craft									
activity, as well as informing									
educational initiatives in									
traditional skills capacity building.									
	x	v	×	v	v	v	v	Y	
6.3 Support ongoing research and	~	X	Х	X	х	X	х	Х	
development of traditional skills									
in relation to built, maritime and									
natural heritage.									
The programme will be designed									
to foster and promote the									
continued research and									
development of traditional skills									
pertinent to Clare's built									
structures, maritime traditions,									
and natural landscapes. It									
emphasizes the preservation and									
enhancement of techniques that									
have historically been integral to									
the county's heritage.									
Programme Structure would									
consist of multiple components,									
including grants for research									
projects, workshops led by									
experts in the respective fields,									
and collaborations with									
educational institutions. There									
will also be initiatives to									
document and archive these skills									
to ensure they remain accessible									
to future generations.									
_									
6.4 The Annual Clare Heritage	Х	X	x	Х	X	X	Х	x	
Networking Events Programme will									
be a structured initiative aimed at									
promoting and celebrating Clare's									
rich heritage. This programme is									
developed through a consultative									

process involving key stakeholders,								
including local heritage								1
enthusiasts, experts, and the								
broader Clare community.								
Programme Structure would								
comprise a series of events								
throughout the year, including								
workshops, lectures, interactive								
sessions, and exhibitions. These								
events will focus on various								
aspects of Clare's heritage, from								
its historical landmarks to its								
traditional arts and crafts.								
Light the Spark, See the Light							I I	
Education and awareness form the b	edrock of	^f heritaae conserv	ation, helping to bring people too	aether to contribute to som	ethina biaaer and l	better than any individual	person or organiso	
7.1 To support partnerships with		lientage conserv						_
3 rd level institutions such as								
Technological University of the								
Shannon: Midlands Midwest								
(TUS), NUIG, University of								
Limerick and GMIT relating to the								
protection of heritage in the								
county including links to post-								
graduate research programmes.								
7.2 In collaboration with local	x	x	X	X	x	X	v	_
	~	^	*	^	^	^	x	
experts, assess and develop								
educational programs focused on								
the enhancement of traditional skills within the county. This								
encompasses workshops in								
primary and post-primary								
institutions, tertiary level courses,								
and apprenticeships.								
Additionally, liaise with								
educational institutions to further								
the awareness of heritage and its								
potential career pathways. This initiative includes:								
Establishing partnerships with modia outlots for								
with media outlets for								
resourceful interactions.								
Collaborating with relevant								
organizations to offer sample								
sessions, field trips, and								1
workshops.								1
• Strengthening the linkage								
between heritage								
appreciation and vocational								
prospects.								
7.3 Promote participation in	х	Х	х	х	X	X	x	
heritage initiatives such as								

inisa	ation can do on their own.	
	X	
	X	

		Screening	for Appropriate Assessment Report – Cou	nty Clare Heritage Plan
(X	х	Х	
K	X	X	X	
ĸ	X	X	X	
K	X	X	X	
nes and initiati	ives in the delivery of heri	tage related projec	ts.	

Schools, Adage a Mounterie and a well and competitions starts as well and competitions starts to the 'too functions hereinge to the 'too functions hereinge schools and competitions starts between interview of the 'too functions' 7.5 Despinement hereinge schools and competitions starts engagement programmes and generations and engagement rectures to the 'too functions' schools and competitions' schools s								
the Connective Weighards Found Vielands Found Viela	Heritage Week, Heritage in							
as wells and competitions such lengths and competitions such lengths and competitions and c	Schools, Adopt a Monument and							
as wells and competitions such lengths and competitions such lengths and competitions and c	the Community Wetlands Forum							
sa be Young Fungean Heining Matxix. 74 Develop a fun, Interactive, 74 Develop a fun, Interactive, 74 Develop a fun, Interactive, 74 Develop a fun, Interactive, 74 Develop a fun, Interactive, 75 Inglement hertage 75 Inglement hertage 78 Develop a functional period a sub-trivial designed for inter- pre-stational period a sub-trivial designed for inter- pre-stational period a sub-trivial designed for inter- pre-stational designed for inter- pre-stational period a sub-trivial designed for inter- pre-stational designed for inter- pre-stational period a sub-trivial designed for inter- pre-stational period a sub-trivial designed for inter- pre-stational designed for inter- pre-stational period a sub-trivial designed for inter- pre-stational designed for inter- pre-stational period a sub-trivial designed for inter- pre-stational period a sub-trivial designed for inter- pre-stational designed for inter- period inter- tis to be athreed related. Develop avershops, coerts, and digital platforms that cater to different age demorphy pre- tis with younger period inter- period inter- period inter- ting stations there due grantman. X X X X X X X X X X X X X X X A stational respectation share and designed for inter- ting sub-trivial and designed for inter- ting sub-trivial respectation share there due grantman. X X X X X X X X X X X X X X X A stational A stationa	as well as and competitions such							
Makero. In the control to the second of the	· · · · · · · · · · · · · · · · · · ·							
7.4 Develop a fun, interactive, Markana Karina,								
heritage learning resource for local series of learning resource resource of learning resource of lear		x x	×	X	x	x	×	
yuong peopin. 15. Implement hertage regegement programmed append to arrue inclusivy and contract of the schedeed inclusions 16. The backbeed inclusions 16.								
7.5 Implement heringagement X <td></td> <td></td> <td></td> <td></td> <td></td> <td></td> <td></td> <td></td>								
engregement programmes degined for inter- paperation. Opportunities for this to be adviewed include: • Collaborate with representatives from varius age goups to identify interests and preferred engregement methods. • Douchop workshops, cents, and digital platforms that cater to different age demographics while promoting shared protections, forcentify interests and preferred engregement methods. • Douchop workshops, cents, and digital platforms that cater to different age demographics while promoting shared preferred level shows where different age demographics intra- traget test operating sessions. • X X X X X X X X X • X •		× ×	Y	v	v	v	v	
deeigred for inter-generational appreciation. Opportunities for inter-generational appreciation. Opportunities for inter-generational appreciation. Opportunities for inter-generational appreciation. Opportunities for various age groups to identify interests and preferred records to identify interests and preferred records of the other second s		^	^	^	^	^	^	
appeel to ensure inclusivity and continuity of heritage appreciation. Opportunities for this to be achieved include: • Collaborate • Collab								
continuity of heritage appreciation. Opportunities for age groups to identify interests and preferred enegagement methods. Develop workshops, events, and digital platforms that cater to different age demographics while promoting shared experiences. Develop workshops, events, and digital platforms that cater to different age demographics while promoting shared experiences. Develop workshops, events, and understanding. Z work with education and training meta and approximations and the stoches intragrate stoches with education and training Board opprovides such as Clare Education and training Board opprovides such as Clare Education and Fraining Board opprovides such as Clare Education and raining Board opprovides from entry and entry and entry and a training new the ducation and training Board opprovide heritage to the community such as the Heritage training and courses for the community such as the Heritage training.								
apercention. Opportunities for this to be achieved include: • Collaborate with representatives from various age groups to identify interacts and preferred engagement methods. • Develop workshops, wents, and digital platforms that catter to different age demographics while promoting shared experiences. Integrate storylelling sessions where objet generations share heritage tails with younger participants. Fotoffing mutual respect and understanding. T Work with education and Training Boards providers such as Clare Education and Training Boards providers such as Clare Education and Faining the constraining.								
this to be achieved include: Collaborator with representatives from various age groups to identify interests and preferred engagement methods. Develop workshops, events, and digtal platforms that cater to different age demographic while promoting shared experiences. Sessions where older greations shared heritage tails with younger participanty. Charling methods. To Develop in Inspiring through Education initiative to engage priving something new and a Transition very routh Heritage project. 7. Work with education and transition very routh Heritage project. 7. Work with education and transing new and a Transition very routh Heritage project. 7. Work with education and transing new and a Transition very routh Heritage project. 7. Work with education and transing new and a Transition very routh Heritage project. 7. Work with education and training moviders such as Clare Boundon of the community such as the Heritage including the concept of starter, having ago, project. 7. Work with education and training new and a Transing here and a training here and a training here and Reading the concept of starter in the starter is the starte								
 Collaborate with representatives from various age groups to identify interests and preferred engagement methods. Develop workshops, wents, and digital platforms that cater to diverse does generations that there does generation initiative to engage project. 7. Work with education and 7. X X X X X X X X X X X X X X X X X X								
representatives from various age groups to identify interests and preferred engagement methods. • Develop vorkshops, events, and digital platforms that cater to different age demographics while promoting shared experiences. Integrate storycelling sessions where older generations share heritage talks with younger participants, fistering mutual respect and understanding. 7.5 Develop an fisphing through Education and a respectively. The store is a story of the story of								
age groups to identify interests and prefered engagement methods. Develop workshops, events, and digial platforms that cater to different age demographics while promoting shared experiences. Integrate storytelling sessions where older generations share heritage tales with younger participants, forching mutual respect and understanding. 7.6 Develop an "inspiring through Education initiative to engage primary and second level shools with heritage induding the concept of 'tasters', having a go, trying something new and a Transition Year Youth Hiertage project. 7.7 Work with education and Training Board to provide heritage in througe and Clare Education and Training Board to provide heritage in the scheme and Reading the Londscape training.								
Interests and preferred engagement methods. • Develop workshops, events, and digtal platforms that cater to different age demographics while promoting shared experiences. Integrate storycalling sessions where older generations share heritage tales with younger participants, fostering mutual respect and understanding. 7.5 Develop and "inspiring through Education influitive to engage primary and second level schools with heritage including the concept of 'tasters', having a go. 7.7 Work with education and training providers such as Clare Education entry. Clare Museum and Clare Education and Training Board to provide Heritage Influence school heritage in Educions and clare functions of the community such as the Heritage in Schools Scheme and Reading the Landscape training.								
engagement methods. Develop workshops, event and digital platforms that cater to different age demographics while primorbing subarde experiences. Integrate storytelling sessions while preventions have heritage takes with younger participants, fosting mutual respect and understanding. 7 Develop and Inspiring through Education' initiative to engage primary and second level schools with heritage including the concept of tasters', having a go, trying something new and a Transition Year Youth Heritage project. 7.7 Work with education and Transition Year Youth Heritage primary and second level schools with heritage including the concept of tasters', having a go, trying something new and a Transition Year Youth Heritage project. 7.7 Work with education and Transition Year Youth Heritage project. 7.7 Work with education and Transition Year Youth Heritage project. 7.7 Work with education and Transition Year Youth Heritage project. 8.8 X X X X X X X X X X X X X A X X X X A X X X X A X X X X A X X X X X A X X X X A X X X X X A X X X X A X X A X X X X A X X X X A X X A X X X A X X A X X A X X A X X A X X X A X X X A X X X A X X X A X X X A X X A X X A X X A X X A X X X A X X X A X X A X X X A X X A X X A X								
 Develop workshops, events, and dgtal platforms that age demographics while promoting shared experiences. Integrate torytelling sessions where older generations share heritage talks with younger participants, fostering mutual respect and understanding. X X X X X X X X X X X X X X X X X X A	interests and preferred							
and digital platforms that cater to different age demographics while promoting shared experiences. Integrate storytelling sessions where older generations share hertage tales with younger participants, fostering mutual respect and understanding. 7.5 Develop an Inspiring through Kucutatori initiative to engage primary and second level schools with hertage including the concept of tasters', having a go, trying something new and a Transition Year Youth Heritage project. 7.7 Work with education and Taining Board to provide heritage training and courses for the community such as the Heritage in Schools Scheme and Reading the Landscape training.	engagement methods.							
cater to different age demographics while promoting shared experiences. Integrate storyteling sessions where older generations share heritage tales with younger participants, fostering mutual respect and understanding.kXXX	Develop workshops, events,							
cater to different age demographics while promoting shared experiences. Integrate storyteling sessions where older generations share heritage tales with younger participants, fostering mutual respect and understanding.kXXX	and digital platforms that							
demographics promoting experiences.while promoting shared experiences.key leadskey leads								
promoting experiences. Integrate storytelling sessions where older generations share hertage tales with youger participants, fostering mutual respect and understanding. 7.5 Develop and "Inspiring through Cable understanding. 7.5 Develop and "Inspiring through that tales with youger and "Inspiring through of tales", have and tales with a conserved level schools with hertage including the concept of tasters', having a go, trying something new and a Transition Year Youth Heritage project.XX								
experiences. Integrate storyeling essions where older generations share heritage tales with younger participants, fostering mutualkXXX <td></td> <td></td> <td></td> <td></td> <td></td> <td></td> <td></td> <td></td>								
Integrate storytelling sessions where older generations share heritage tales with younger participants, fostering mutual respect and understanding. 7.6 Develop an 'inspiring through Education' initiative to engage primary and second level schools with heritage including the concept of 'tasters', having a go, trying something new and a Transition Year Youth Heritage project. 7.7 Work with education and training providers such as Clare Education chrenc, Clare Musuem and Clare Education and Training Board to provide heritage training and courses for the community such as the Heritage in Schools Scheme and Reading the Landscape training.								
<pre>where older generations share heritage tales with younger participants, fostering mutual respect and understanding.</pre> X X X X X X X X X X X X Subject on initiative to engage primary and second level schools with heritage including the concept of tasters', having a go, trying something new and a Transition Year Youth Heritage project. X X X X X X X X X X X X York with education and training providers such as Clare Education and Training Board to provide heritage training and courses for the community such as the Heritage in Schools Scheme and Reading the Landscape training.								
heritage tales with younger participants, fostering mutual respect and understanding. 7.6 Develop an 'Inspiring through Education' initiative to engage primary and second level schools with heritage including the concept of 'tasters', having a go, trying something new and a Transition Year Youth Heritage project. 7.7 Work with education and training providers such as Clare Education chre, Clare Museum and Clare Education and Training Board to provide hertage in Schools Scheme and Reading the Landscape training.								
participants, fostering mutual respect and understanding. respect and understanding. rSD evelop and 'Inspiring through Education' initiative to engage primary and second level schools with heritage including the concept of 'tasters', having a go, trying something new and a Transition Year Youth Heritage project. 7.7 Work with education and 7.7 Work with education and 7.7 Work with education and 7.7 Work with education and raining providers such as Clare- Education Centre, Clare Museum and Clare Education and Training Board to provide heritage in Schools Scheme and Reading the Landscape training.								
respect and understanding.Image: Constraint of the constrai								
7.6 Develop an 'Inspiring through Education' initiative to engage primary and second level schools with heritage including the concept of 'tasters', having a go, trying something new and a Transition Year Youth Heritage project.XXXXXXX7.7 Work with education and training providers such as Clare Education Centre, Clare Museum and Clare Education and Training Board to provide heritage in Schools Scheme and Reading the Landscape training.XXXXXXX								
Education initiative to engage primary and second level schools with heritage including the concept of fasters', having a go, trying something new and a Transition Year Youth Heritage project. 7. Work with education and X X X X X X X X X X X X X X X X X X X		Y Y	Y	× ×	v	v	Y	
primary and second level schools with heritage including the concept of 'tasters', having a go, trying something new and a Transition Year Youth Heritage project. 7.7 Work with education and training providers such as Clare Education Centre, Clare Museum and Clare Education Centre, Clare Museum and Clare Education and Training Board to provide heritage training and courses for the community such as the Heritage in Schools Scheme and Reading the Landscape training.		^	^	^	^	^	^	
with heritage including the concept of 'tasters', having a go, trying something new and a Transition Year Youth Heritage project. 7.7 Work with education and training providers such as Clare Education and Training Board to provide heritage training and courses for the community such as the Heritage in Schools Scheme and Reading the Landscape training.								
concept of 'tasters', having a go, trying something new and a Transition Year Youth Heritage project. 7.7 Work with education and Training providers such as Clare Education Centre, Clare Museum and Clare Education and Training Board to provide heritage training and courses for the community such as the Heritage in Schools Scheme and Reading the Landscape training.								
trying something new and a Transition Year Youth Heritage project. 7.7 Work with education and training providers such as Clare Education Centre, Clare Museum and Clare Education and Training Board to provide heritage training and courses for the community such as the Heritage in Schools Scheme and Reading the Landscape training.								
Transition Year Youth Heritage project.Image: Second Seco								
project.Image: specific								
7.7 Work with education and training providers such as Clare Education Centre, Clare Museum and Clare Education and Training Board to provide heritage training and courses for the community such as the Heritage in Schools Scheme and Reading the Landscape training.XXXXXX								
training providers such as Clare Education Centre, Clare Museum and Clare Education and Training Board to provide heritage training and courses for the community such as the Heritage in Schools Scheme and Reading the Landscape training.								
Education Centre, Clare Museum and Clare Education and Training Board to provide heritage training and courses for the community such as the Heritage in Schools Scheme and Reading the Landscape training.		X X	X	X	X	X	X	
and Clare Education and Training Image: Clare Education and Training Board to provide heritage training Image: Clare Education and Training and courses for the community Image: Clare Education and Training such as the Heritage in Schools Image: Clare Education and Training Scheme and Reading Landscape training. Image: Clare Education and Training								
Board to provide heritage training and courses for the community such as the Heritage in Schools Scheme and Reading the Landscape training.								
and courses for the community such as the Heritage in Schools Scheme and Reading the Landscape training.	-							
such as the Heritage in Schools Scheme and Reading the Landscape training.								
Scheme and Reading the Image: Constraining the straining the straini								
Landscape training.	such as the Heritage in Schools							
	Scheme and Reading the							
Ongoing Actions and Collaborations	Landscape training.							
	Ongoing Actions and Collaborations							
To continue to support the on-going collaboration with key stakeholders and the implementation of plans, strategies, programmes and initiatives in the delivery of heritage related projects.								

8.1 To continue to support the implementation of key plans,	Х	х	Х	x	X	X	х
strategies, programmes and							
initiatives in the county including							
the following:							
• Ireland's 4th National							
Biodiversity Action Plan (NBAP)							
- Actions relating to County							
Clare							
County Clare Biodiversity							
Action Plan 2024-2030							
All-Ireland Pollinator Plan							
2021-2025							
Clare Climate Change Adaption							
Strategy 2019-2024							
Clare Climate Action Plan							
2024-2029							
Creative Ireland Programme							
2023-2027							
Strategic Integrated							
Framework Plan for the							
Shannon Estuary							
• Inis Cealtra Visitor							
Management Plan							
Cliffs of Moher Strategy 2040							
Local Authorities Waters							
Programme (LAWPRO)							
To Support the work, and develop							
further initiatives to support the							
collaborative and combined							
efforts, of the following key							
stakeholders:							
Burren and Cliffs of Mohr							
UNESCO Geopark							
Burren Eco-Tourism Network							
(BEN) – and the development							
of eco-tourism initiatives and							
sustainable green tourism							
throughout the county							
Burrenbeo Trust and Burren Farming and conservation							
Farming and conservation							
Programme and the education initiatives and Conservation							
Volunteers Programme.							
To continue to support on-going							
initiatives:							
				I	1	I	

1	
X	

Town Centre Health Checks					
Annual programme of events					
and activities of Clare					
Archaeological and Historical					
Societies, Cuimhneamh an					
Chláir, Clare Roots, the County					
Clare Heritage & Genealogy					
Centre, among others.					
Annual Heritage Week Events					

3.1 Identification of Potential Likely Significant Effects

The Heritge Plan aims to identify priorities for action, establish a framework for the management of heritage at local level and increase awareness, appreciation and enjoyment of our heritage for all. The actions set down in the Heritage Plan 2017-2023 are principally focused on communicating the value of our heritage to improve awareness. It is not considered that any of the 41 actions will have a direct, indirect or cumulative impact on European sites. The actions will not result in any works which could potentially impact on European Sites either directly, indirectly, or in combination with other plans and projects. A significant number of the actions relate to the collation of data, surveys or awareness/education/training activities which should enhance heritage awareness and protection as assessed in Table 3.0.

4.0 Article 6(3) screening statement and conclusions

The findings of this screening are presented following the European Commission guidance document *Assessment of Plans and Projects Significantly affecting European Sites: Methodological Guidance on the provisions of Article 6(3) abd 6(4) of the Habitats Directive 92/43/EEC (EC, 2001) and DEHLG's Guidance on the Appropriate Assessment of Plans and Projects in Ireland (DEHLG, 2009; 2010)*

4.1 Concluding Statement

The proposed County Heritage Plan is not directly connected with or necessary to the conservation management of any European site. Screening has established that in view of best scientific knowledge and on the basis of objective information, either individually or in combination with other plans or projects, is not likely to have significant effects on the conservation objectives of any European site within the 15km zone of influence.

Therefore, in accordance with *Appropriate Assessment of Plans and Projects in Ireland Guidance for Planning Authorities (2010);* as significant impacts can be ruled out no further assessment is required.

Appendix A – Details of European Sites within the Zone of Influence

SAC Name	Site Code	Qualifying Interests
Ballyallia Lake SAC	000014	It is a naturally eutrophic lake which is a habitat listed under Annex I of the Habitats Directive. It also contains significant numbers of the Whooper Swan which is an Annex I species under the Birds Directive.
Ballycullinan Lake SAC	000016	Designated for the presence of Cladium fen, a habitat listed under Annex I of the EU Habitats Directive.
Ballyogan Lough SAC	000019	This site contains the Annex I species Cladium fen.
Black Head – Poulsallagh Complex SAC & pNHA	000020	Designated for the presence of Annex I species such as Reefs, Perennial vegetation of stony banks, Alpine Heaths, <i>Juniperus communis</i> formations on heaths or calcareous grasslands, lowland hay meadows (<i>Alopecurus pratensis, Sanguisorba officinalis</i>), Petrifying springs with tufa formation, limestone pavements and submerged or partly submerged sea caves. In addition, the site contains the Annex II species such as <i>Petalophyllum ralfsii</i> .
Danes Hole, Poulnalecka SAC	000030	This site is significant as it is a winter hibernation site and a mating site of the Lesser horseshoe bat (<i>Rhinolophus hipposideros</i>), which is a species listed under Annex II of the EU Habitats Directive.
Dromore Woods and Loughs SAC	000032	This is designated for the presence of several naturally eutrophic lakes with Magnopotamion and Hydrocharition-type vegetation and limestone pavements which are listed under Annex I of the EU Habitats Directive as well as the Otter which is listed under Annex II of the EU Habitats Directive.
Inagh River Estuary SAC & pNHA	000036	Species listed under Annex I of the EU Habitats Directive such as Salcornia and other annuals colonizing mud and sand, Atlantic salt meadows (<i>Glauco- Puccinellietalia maritimi</i>), Mediterranean salt meadows (<i>Juncetalia maritimi</i>), shifting dunes along the shoreline with <i>Ammophila arenaria</i> (white dunes) and fixed coastal dunes with herbaceous vegetation (grey dunes).
Pouladatig Cave SAC	000037	Designated for the presence of the Lesser horseshoe bat (Rhinolophus
Lough Gash Turlough SAC	000051	This site is significant as it is a Turlough habitat under Annex I of the EU Habitats Directive.
Moneen Mountain SAC	000054	Designated for the presence of limestone pavement and its associated calcareous grassland and juniper scrub and heaths which are listed under Annex I of the EU Habitats Directive. The Lesser horseshoe bat (<i>Rhinolophus hipposideros</i>) can be found at this site and is listed under Annex II of the EU Habitats Directive.
Moyree River System SAC	000057	Limestone pavement, floating river vegetation, alkaline fen and caves are the Annex I Habitats located at this site. It is an internationally important summer roosting and hibernation site for the Lesser horseshoe bat (<i>Rhinolophus hipposideros</i>) which is listed under Annex II of the EU Habitats Directive.
Poulnagordon Cave (Quin) SAC	000064	Designated for the presence of a natural cave which is listed under Annex I of the EU Habitats Directive. The Lesser horseshoe bat (<i>Rhinolophus hipposideros</i>), a species listed under Annex II of the Habitats Directive, uses the cave as a hibernation site.
Galway Bay Complex SAC & pNHA	000268	This site has the following significant habitats which are listed under Annex I of the EU Habitats Directive: Mudflats and sandflats not covered by seawater at low tide, coastal lagoons, large shallow inlets and bays, reefs, perennial vegetation of stony banks, Salicornia and other annuals colonizing mud and sand, Atlantic salt meadows (<i>Glauco-Puccinellietalia maritimae</i>), Mediterranean Salt Meadows (<i>Juncetalia maritime</i>), Turloughs,

		Juniperus communis formations on calcareous heaths or grasslands, Semi-natural dry grasslands and
		scrubland facies on calcareous substrates (<i>Festuco Brometalia</i>) (important orchid sites), Calcareous fens with (<i>Cladium mariscus</i>) and species of the <i>Caricion davallianae</i> and Alkaline fens. The Otter (<i>Lutra lutra</i>) and the Common seal (<i>Phoca vitulina</i>) are the species found at this site which are listed under Annex II of the EU Habitats Directive.
Loughatorick South Bog SAC	000308	Designated for the presence of the Blanket bog (active only) habitat, listed under Annex I of the EU Habitats Directive.
Ballyteige (Clare) SAC	000994	This site consists of Molina meadows on calcareous, peaty or clavey-silt laden soils (<i>Molinion caeruleae</i>), a habitat listed under Annex I of the EU Habitats Directive.
Ballyvaughan Turlough SAC	000996	Designated for the presence of Turloughs which are listed under Annex I of the EU Habitats Directive.
Glenomra Wood SAC	001013	This site consists of Old sessile oak woods with Ilex and Blechnum in British Isles, listed under Annex I of the EU Habitats Directive.
Carrowmore Point to Spanish Point and Islands SAC & pNHA	001021	Designated for the presence of the following habitats listed under Annex I of the EU Habitats Directive: Coastal lagoons, Reefs, Perennial vegetation of stony banks and Petrifying springs with tufa formation (Cratoneurion).
Termon Lough SAC	001321	Termon Lough SAC is situated approximately 6 km south-west of Gort, on the border between Counties Clare and Galway. It consists of a series of three turloughs, with low, drift-covered slopes on all sides except in the north-east, where a small area of limestone pavement is found. Designated for the presence of Turloughs, a habitat listed under Annex I of the EU Habitats Directive.
Glendree Bog SAC	001912	Designated for the presence of Blanket Bog (active only), a habitat listed under Annex I of the EU Habitats Directive.
East Burren Complex SAC	001926	This site has the following habitats which are listed under Annex I of the EU Habitats Directive: Hard oligo- mesotrophic waters with benthic vegetation of Chara spp., Turloughs, Alpine and Boreal Heaths, Juniperus communis formations on heaths or calcareous grasslands, Semi-natural dry grasslands and scrubland facies on calcareous substrates (<i>Festuco Brometalia</i>) (important orchid sites), lowland hay meadows (<i>Alopecurus pratensis, Sanguisorba officinalis</i>), Calcareous fens with <i>Cladium mariscus</i> and species of the <i>Caricon davallianae</i> , Petrifying springs with tufa formation (Cratoneurion), Alkaline fens, Limestone pavements, Caves not open to the public, Alluvial forests with <i>Alnus glutinosa</i> and <i>Fraxinus excelsior</i> (<i>Alno- Padion, Alnion incaanae, Salicion albae</i>). The Otter (<i>Lutra lutra</i>) is found at this site and is listed under Annex II of the EU Habitats Directive.
Old Domestic Building (Keevagh) SAC	002010	Designated for the presence of the Lesser horseshoe bat (<i>Rhinolophus hipposideros</i>) which is listed under Annex II of the EU Habitats Directive.
Newhall and Edenvale Complex SAC	002091	This site is significant as it consists of the habitat Caves not open to the public which is a habitat listed under Annex I of the EU Habitats Directive. The Lesser horseshoe bat (<i>Rhinolophus hipposideros</i>), an Annex II species can also be found at this location.
Pollagoona Bog SAC	002126	Designated for the presence of Blanket bog (active only) which is a habitat listed under Annex I of the EU Habitats Directive.

Newgrove House SAC	002157	This site is significant as the Lesser horseshoe bat (<i>Rhinolophus hipposideros</i>) which is listed under Annex II of the EU Habitats Directive can be found here.
Lower River Shannon SAC	002165	Designated for the presence of the following habitats under Annex I of the EU Habitats Directive: Sandbanks which are slightly covered by sea water all the time, Estuaries, Mudflats and sandflats not covered by seawater at low tide, Coastal lagoons, Large shallow inlets and bays, Reefs, Perennial vegetation of stony banks, Vegetated sea cliffs of the Atlantic and Baltic coasts, Salcornia and other annuals colonizing mud and sand, Spartina swards (<i>Spartinion maritimae</i>), Atlantic salt meadows (<i>Glauco-Puccinellietalia maritimae</i>), Mediterranean salt meadows (<i>Juncetalia maritimi</i>), Molina meadows on calcareous, peaty or clavey-silt laden soils (<i>Molinion caeruleae</i>) and Alluvial forests with <i>Alus glutinosa</i> and <i>Fraxinus excelsior (Alno-Padion, Alnion incanae, Salicion albae</i>). Annex II species which are present at this site include the Freshwater pearl mussel (<i>Margaritifera margaritifera</i>), Sea lamprey (<i>Petromyzon marinus</i>), Brook lamprey (<i>Lampetra planeri</i>), River lamprey (<i>Lampetra fluviatilis</i>), Salmon (<i>Salmo salar</i>), Bottle-nosed dolphin (<i>Tursiops truncatus</i>) and the Otter (<i>Lutra lutra</i>).
Old Farm Buildings, Ballymacrogan SAC	002245	This site is significant as the Lesser horseshoe bat (<i>Rhinolophus hipposideros</i>) which is listed under Annex II of the EU Habitats Directive can be found here.
Ballycullinan, Old Domestic Building SAC	002246	Designated for the presence of the Lesser horseshoe bat (<i>Rhinolophus hipposideros</i>) which is listed under Annex II of the EU Habitats Directive.
Toonagh Estate SAC	002247	This site is significant as the Lesser horseshoe bat (<i>Rhinolophus hipposideros</i>) which is listed under Annex II of the EU Habitats Directive can be found here.
Carrowmore Dunes SAC	002250	Designated for the presence of the following habitats listed under Annex I of the EU Habitats Directive: Reefs, Embryonic shifting dunes, Shifting dunes along the shoreline with <i>Ammophila arenaria</i> (white dunes) and Fixed coastal dunes with herbaceous vegetation (grey dunes). The Annex II species narrow-mouthed whorl snail (<i>Vertigo angustior</i>) can also be located at this site.
Kilkee Reefs SAC	002264	This site is significant as it consists of a Reef habitat and a shallow bay habitat which is both listed under Annex I of the EU Habitats Directive.
Slieve Bernagh Bog SAC	002312	Designated for the presence of blanket bog, wet heath and dry heath which are habitats that are listed under Annex I of the EU Habitats Directive.
Old Domestic Buildings, Rylane SAC	002314	This site contains two important breeding roosts of the Lesser horseshoe bat (<i>Rhinolophus hipposideros</i>) which is listed under Annex II of the Habitats Directive.
Ratty River Cave SAC	002316	Designated for the presence of a cave which is listed under Annex I of the EU Habitats Directive and it is a significant winter roost and a breeding site of the Lesser horseshoe bat (<i>Rhinolophus hipposideros</i>) which is listed under Annex II of the EU Habitats Directive.
Cregg House Stables, Crusheen	002317	This site contains an important breeding roost of the Lesser horseshoe bat (<i>Rhinolophus hipposideros</i>) which is listed under Annex II of the Habitats Directive. Situated approx. 1km from the Clare Border.
Knockanira House SAC	002318	This site is significant as it contains an important maternity roost of the Lesser horseshoe bat (<i>Rhinolophus hipposideros</i>) which is listed under Annex II of the EU Habitats Directive.

Kilkishen House SAC	002319	Designated for the presence of an important winter roost of the Lesser horseshoe bat (<i>Rhinolophus hipposideros</i>) which is listed under Annex II of the Habitats Directive.
Tullaher Lough and Bog SAC	002343	Significant site as it consists of an active raised bog, degraded raised bog and Rhynchosporion and transition mire which are listed on Annex I of the EU Habitats Directive.
Ardrahan Grassland SAC	002244	Designated for Alpine and Boreal heaths, Juniperus communis formations on heaths or calcareous grasslands Semi-natural dry grasslands and scrubland facies on calcareous substrates (<i>Festuco-Brometalia</i>) (* important orchid sites) and Limestone pavements which are listed on Annex I of the EU Habitats Directive.
Askeaton Fen Complex SAC	002279	Designated for Calcareous fens with <i>Cladium mariscus</i> and species of the <i>Caricion davallianae</i> and Alkaline fens which are listed on Annex I of the EU Habitats Directive.
Ballinduff Turlough SAC	002295	Designated for the presence of a turlough. The turlough is late-draining and a pool persists into June or July and re-floods easily. Turloughs are listed on Annex I of the EU Habitats Directive.
Barrigone SAC	000432	Designated for Juniperus communis formations on heaths or calcareous grasslands, Semi-natural dry grasslands and scrubland facies on calcareous substrates (<i>Festuco-Brometalia</i>) (* important orchid sites), Limestone pavements and <i>Euphydryas aurinia</i> (Marsh Fritillary) [1065]. These habitats are listed on Annex I of the EU Habitats Directive.
Barroughter Bog SAC	000231	Designated for Active raised bogs, degraded raised bogs still capable of natural regeneration and Depressions on peat substrates of the Rhynchosporion These habitats are listed on Annex I of the EU Habitats Directive.
Caherglassaun Turlough SAC	000238	Designated for the presence of a turlough. Turloughs are listed on Annex I of the EU Habitats Directive.
Cahermore Turlough SAC	002294	Designated for the presence of a turlough. Turloughs are listed on Annex I of the EU Habitats Directive.
Carrowbaun, Newhall and Ballylee Turloughs SAC	002293	Designated for the presence of a turlough. Turloughs are listed on Annex I of the EU Habitats Directive.
Castletaylor Complex SAC	000242	Designated for Turloughs, Alpine and Boreal heaths, Juniperus communis formations on heaths or calcareous grasslands, Semi-natural dry grasslands and scrubland facies on calcareous substrates (<i>Festuco-Brometalia</i>) (* important orchid sites) and Limestone pavements. These habitats are listed on Annex I of the EU Habitats Directive.
Clare Glen SAC	000930	Designated for Old sessile oak woods with Ilex and Blechnum in the British Isles and <i>Trichomanes speciosum</i> (Killarney Fern). This habitat is listed on Annex I of the EU Habitats Directive and Killarney Fern is listed in Annex II and IV of the Habitats Directive
Cloonmoylan Bog SAC	000248	Designated for Active raised bogs, Degraded raised bogs still capable of natural regeneration, Depressions on peat substrates of the Rhynchosporion and Bog woodland. These habitats are listed on Annex I of the EU Habitats Directive.
Connemara Bog Complex SAC	002034	Designated for Coastal lagoons, Reefs, Oligotrophic waters containing very few minerals of sandy plains (<i>Littorelletalia uniflorae</i>), Oligotrophic to mesotrophic standing waters with vegetation of the <i>Littorelletea</i>

		<i>uniflorae</i> and/or <i>Isoeto-Nanojuncetea</i> , Natural dystrophic lakes and ponds, Water courses of plain to montane levels with the <i>Ranunculion fluitantis</i> and <i>Callitricho-Batrachion</i> vegetation, Northern Atlantic wet heaths with <i>Erica tetralix</i> , European dry heaths, Molinia meadows on calcareous, peaty or clayey-silt-laden soils (<i>Molinion caeruleae</i>), Blanket bogs (* if active bog), Transition mires and quaking bogs, Depressions on peat substrates of the Rhynchosporion, Alkaline fens, Old sessile oak woods with Ilex and Blechnum in the British Isles, <i>Euphydryas aurinia</i> (Marsh Fritillary), <i>Salmo salar</i> (Salmon), <i>Lutra lutra</i> (Otter) and <i>Najas flexilis</i> (Slender Naiad). These habitats are listed on Annex I of the EU Habitats Directive. Slender Naiad, Otter and Salmon are listed in Annex II and IV of the Habitats Directive. Marsh Fritillary is listed in Annex II of the Habitats Directive
Coole-Garryland Complex SAC	000252	Designated for Natural eutrophic lakes with Magnopotamion or Hydrocharition - type vegetation, Turloughs, Rivers with muddy banks with <i>Chenopodion rubri</i> p.p. and <i>Bidention</i> p.p. vegetation, Juniperus communis formations on heaths or calcareous grasslands, Semi-natural dry grasslands and scrubland facies on calcareous substrates (<i>Festuco-Brometalia</i>) (* important orchid sites), Limestone pavements and <i>Taxus baccata</i> woods of the British Isles. These habitats are listed on Annex I of the EU Habitats Directive.
Curraghchase Woods SAC	000174	Designated for Alluvial forests with <i>Alnus glutinosa</i> and Fraxinus excelsior (<i>Alno-Padion, Alnion incanae, Salicion albae</i>), <i>Taxus baccata</i> woods of the British Isles, <i>Vertigo moulinsiana</i> (Desmoulin's Whorl Snail) and <i>Rhinolophus hipposideros</i> (Lesser horseshoe bat). These habitats are listed on Annex I of the EU Habitats Directive. Desmoulin's Whorl Snail) is listed in Annex II of the Habitats Directive and Lesser horseshoe bat are listed in Annex II and IV of the Habitats Directive.
Derrycrag Wood Nature Reserve SAC	000261	Designated for Old sessile oak woods with Ilex and Blechnum in the British Isles. Theis habitat is listed on Annex I of the EU Habitats Directive.
Drummin Wood SAC	002181	Designated for Old sessile oak woods with Ilex and Blechnum in the British Isles. This habitat is listed on Annex I of the EU Habitats Directive.
Glenstal Wood SAC	001432	Designated for <i>Trichomanes speciosum</i> (Killarney Fern). This habitat is listed on Annex I of the EU Habitats Directive.
Gortacarnaun Wood SAC	002180	Designated for Old sessile oak woods with Ilex and Blechnum in the British Isles. This habitat is listed on Annex I of the EU Habitats Directive.
Inisheer Island SAC	001275	Designated for Coastal lagoons, Reefs, European dry heaths, Semi-natural dry grasslands and scrubland facies on calcareous substrates (<i>Festuco-Brometalia</i>) (* important orchid sites), Lowland hay meadows (<i>Alopecurus pratensis, Sanguisorba officinalis</i>) and Limestone pavements. This habitat is listed on Annex I of the EU Habitats Directive.
Inishmaan Island SAC	000212	Designated for Reefs, Perennial vegetation of stony banks, Vegetated sea cliffs of the Atlantic and Baltic coasts, Embryonic shifting dunes, Shifting dunes along the shoreline with <i>Ammophila arenaria</i> (white dunes), Machairs (* in Ireland), European dry heaths, Semi-natural dry grasslands and scrubland facies on calcareous substrates (<i>Festuco-Brometalia</i>) (* important orchid sites), Lowland hay meadows (<i>Alopecurus pratensis, Sanguisorba officinalis</i>) and Limestone pavements. These habitats are listed on Annex I of the EU Habitats Directive.
Inishmore Island SAC	000213	Designated for Coastal lagoons, Reefs, Perennial vegetation of stony banks, Vegetated sea cliffs of the Atlantic and Baltic coasts, Embryonic shifting dunes, Shifting dunes along the shoreline with Ammophila arenaria (white

		dunes), Fixed coastal dunes with herbaceous vegetation (grey dunes), Dunes with <i>Salix repens</i> ssp. argentea (<i>Salicion arenariae</i>), Humid dune slacks, Machairs, European dry heaths, Alpine and Boreal heaths, Semi- natural dry grasslands and scrubland facies on calcareous substrates (<i>Festuco-Brometalia</i>) (* important orchid sites), Lowland hay meadows (<i>Alopecurus pratensis, Sanguisorba officinalis</i>), Limestone pavements, Submerged or partially submerged sea caves and <i>Vertigo angustior</i> (Narrow-mouthed Whorl Snail). These habitats are listed on Annex I of the EU Habitats Directive. Narrow-mouthed Whorl Snail is listed in Annex II of the Habitats Directive
Keeper Hill SAC	001197	Designated for Northern Atlantic wet heaths with <i>Erica tetralix</i> and Blanket bogs (*if active bog). These habitats are listed on Annex I of the EU Habitats Directive.
Kerry Head Shoal SAC	002263	Designated for Reefs. This habitat is listed on Annex I of the EU Habitats Directive.
Kiltartan Cave (Coole) SAC	000286	Designated for Caves do not open to the public and <i>Rhinolophus hipposideros</i> (Lesser horseshoe bat). This habitat is listed on Annex I of the EU Habitats Directive. Lesser horseshoe bat is listed in Annex II and Annex IV of the Habitats Directive.
Kiltiernan Turlough SAC	001285	Designated for the presence of a turlough. Turloughs are listed on Annex I of the EU Habitats Directive.
Lough Corrib SAC	000297	Designated for Oligotrophic waters containing very few minerals of sandy plains (<i>Littorelletalia uniflorae</i>), Oligotrophic to mesotrophic standing waters with vegetation of the <i>Littorelleta uniflorae</i> and/or <i>Isoeto-</i> <i>Nanojuncetea</i> , Hard oligo-mesotrophic waters with benthic vegetation of Chara spp., Water courses of plain to montane levels with the <i>Ranunculion fluitantis</i> and <i>Callitricho-Batrachion</i> vegetation, Semi-natural dry grasslands and scrubland facies on calcareous substrates (<i>Festuco-Brometalia</i>) (* important orchid sites), Molinia meadows on calcareous, peaty or clayey-silt-laden soils (<i>Molinion caeruleae</i>), Active raised bogs, Degraded raised bogs still capable of natural regeneration, Depressions on peat substrates of the Rhynchosporion, Calcareous fens with <i>Cladium mariscus</i> and species of the <i>Caricion davallianae</i> , Petrifying springs with tufa formation (Cratoneurion), Alkaline fens, Limestone pavements, Old sessile oak woods with llex and Blechnum in the British Isles, Bog woodland, <i>Margaritifera margaritifera</i> (Freshwater Pearl Mussel), <i>Austropotamobius pallipes</i> (White-clawed Crayfish), <i>Petromyzon marinus</i> (Sea Lamprey), <i>Lampetra planeri</i> (Brook Lamprey), <i>Salmo salar</i> (Salmon), <i>Rhinolophus hipposideros</i> (Lesser horseshoe bat), <i>Lutra lutra</i> (Otter), <i>Najas flexilis</i> (Slender Naiad), <i>Hamatocaulis vernicosus</i> (Slender Green Feather-moss) [6216] These habitats are listed on Annex I of the EU Habitats Directive. Freshwater Pearl Mussel, White Clawed Crayfish, Salmon, Otter, Slender Naiad are listed in Annex II and Annex IV of the Habitats Directive. Sea lamprey, Brook Lamprey and Slender Green Feather-Moss are listed in Annex II of the Habitats Directive.
Lough Coy SAC	002117	Designated for the presence of a turlough. Turloughs are listed on Annex I of the EU Habitats Directive.
Lough Cutra SAC	000299	Designated for <i>Rhinolophus hipposideros</i> (Lesser horseshoe bat). Lesser horseshoe bat is listed in Annex II and Annex IV of the Habitats Directive
Lough Derg, North-east Shore SAC	002241	Designated for Juniperus communis formations on heaths or calcareous grasslands, Calcareous fens with <i>Cladium mariscus</i> and species of the <i>Caricion davallianae</i> , Alkaline fens, Limestone pavements, Alluvial forests with <i>Alnus glutinosa</i> and Fraxinus excelsior (<i>Alno-Padion, Alnion incanae, Salicion albae</i>) and <i>Taxus baccata</i> woods of the British Isles. These habitats are listed on Annex I of the EU Habitats Directive.

Lough Fingall Complex SAC	000606	Designated for Turloughs, Alpine and Boreal heaths, Juniperus communis formations on heaths or calcareous grasslands, Semi-natural dry grasslands and scrubland facies on calcareous substrates (<i>Festuco-Brometalia</i>) (* important orchid sites), Calcareous fens with <i>Cladium mariscus</i> and species of the <i>Caricion davallianae</i> , Limestone pavements and <i>Rhinolophus hipposideros</i> (Lesser horseshoe bat). These habitats are listed on Annex I of the EU Habitats Directive. Lesser horseshoe bat is listed in Annex II and Annex IV of the Habitats Directive
Moanveanlagh Bog SAC	002351	Designated for Active raised bogs, Degraded raised bogs still capable of natural regeneration and Depressions on peat substrates of the Rhynchosporion. These habitats are listed on Annex I of the EU Habitats Directive
Peterswell Turlough SAC	000318	Designated for the presence of a turlough and Rivers with muddy banks with <i>Chenopodion rubri</i> p.p. and Bidention p.p. vegetation. These habitats are listed in Annex I of the EU Habitats Directive.
Pollnaknockaun Wood Nature Reserve SAC	000319	Designated for Old sessile oak woods with Ilex and Blechnum in the British Isles. This habitat is listed on Annex I of the EU Habitats Directive.
River Shannon Callows SAC	000216	Designated for Molinia meadows on calcareous, peaty or clayey-silt-laden soils (<i>Molinion caeruleae</i>), Lowland hay meadows (<i>Alopecurus pratensis, Sanguisorba officinalis</i>), Alkaline fens, Limestone pavements, Alluvial forests with <i>Alnus glutinosa</i> and Fraxinus excelsior (<i>Alno-Padion, Alnion incanae, Salicion albae</i>) and <i>Lutra lutra</i> (Otter). These habitats are listed on Annex I of the EU Habitats Directive. Otter is listed in Annex II and Annex IV of the Habitats Directive.
Rosturra Wood SAC	001313	Designated for Old sessile oak woods with Ilex and Blechnum in the British Isles. This habitat is listed on Annex I of the EU Habitats Directive.
Scohaboy (Sopwell) Bog SAC	002206	Designated for Degraded raised bogs still capable of natural regeneration. This habitat is listed on Annex I of the EU Habitats Directive.
Silvermine Mountains SAC	000939	Designated for Northern Atlantic wet heaths with <i>Erica tetralix</i> and Species-rich Nardus grasslands, on siliceous substrates in mountain areas (and submountain areas, in Continental Europe). These habitats are listed on Annex I of the EU Habitats Directive.
Silvermines Mountains West SAC	002258	Designated for Northern Atlantic wet heaths with <i>Erica tetralix</i> , European dry heaths and Calaminarian grasslands of the <i>Violetalia calaminariae</i> . These habitats are listed on Annex I of the EU Habitats Directive.
Sonnagh Bog SAC	001913	Designated for Blanket bogs (* if active bog). This habitat is listed on Annex I of the EU Habitats Directive.
Tory Hill SAC	000439	Designated for Semi-natural dry grasslands and scrubland facies on calcareous substrates (<i>Festuco-Brometalia</i>) (* important orchid sites), Calcareous fens with <i>Cladium mariscus</i> and species of the <i>Caricion davallianae</i> and Alkaline fens. These habitats are listed on Annex I of the EU Habitats Directive.